



2014-2015 FINAL DOCUMENT





BUDGET

SDBIP

ANNUAL

REPORT

TABLE OF CONTENTS

SECTION A: Executive Summary

SECTION B: Situational Analysis

SECTION C: Vision

SECTION D: Mission

SECTION E: Strategic Objectives

SECTION F: Development Strategies

KPA 1. Spatial Analysis and Rationale

KPA 2. Basic Service Delivery

KPA 3. Local Economic Development

KPA 4. Municipal Transformation and Organisational Development

KPA 5. Municipal Financial Viability and Management

KPA 6. Good Governance and Public Participation

SECTION G: POWERS AND FUNCTIONS OF THE MUNICIPALITY

SECTION H: SPATIAL ECONOMY AND DEVELOPMENT RATIONAL

SECTION F: STATUS QUO ASSESSMENT

SECTION F: Development Strategies

SECTION F: OBJECTIVES

SECTION J: SECTOR PLANS

ANNEXURES

- 1. Spatial Development Framework
- 2.Disaster Management Framework
- 3. Agricultural Sector Plan
- **4.Area Based Plans**
- 5. Public Participation Framework
- 6.. Integrated Waste Management
- 7.. Tourism Sector Plan
- 8.Performance Management Framework
- 9.Khulisa Umnotho LED Strategy
- 10. Integrated Waste Management Plan
- 11. Integrated Transport Plan
- 11. Disability Plan

SECTION: Development Strategies Programmes and Projects

SECTION: Alignment with National and Provincial Objectives and

Programmes

SECTION: Programmes and Projects of other spheres.

BUDGET

Executive Summary

Thabo Mofutsanyana District Municipality (DC19) was established in terms of the Municipal Structures Act (Act 117 of 1998) and proclaimed in the Provincial Gazette, Notice No 184, on 28 September 2000. During the May, 2011 local government municipality boundries were altered.

By provincial gazette of May 2011, the District together with Motheo District were de-established. Parts of Motheo now form part of the Mangaung Metro. Thabo-Mofutsanyana District Municipality was by the same notice re-established, to now include Mantsopa, which was part of Motheo as one of its local municipalities.

Location



Thabo Mofutsanyana District forms the north eastern part of the Free State Province and is one of four district municipalities in the Free State.

It is bordered by all of the other district municipalities of the province namely, Lejweleputswa District in the west, Fezile Dabi District in the north and Xhariep District in the south, as well as the Mangaung Metro in the southwest. Other borders are with the Kingdom of Lesotho in the south east, Kwa-Zulu Natal Province in the east and Mpumalanga Province in the north east.

Topographically the district is bordered for most of its eastern border by the Maluti and Drakensberg mountains. Hydrologically the district is located between the Vaal River to the north, and Orange river to the south, with rivers within the district draining towards these rivers.

Thabo Mofutsanyana consists of six local municipal areas, with Setsoto forming the south western section, Dihlabeng the south middle section, Nketoana the north middle section, Maluti a Phofung the south eastern section and Phumelela the north eastern section of the district. The district includes the former homelands of OwaOwa.

The table below identifies twenty six urban centres for the Thabo Mofutsanyna District, grouped per its respective local municipality:

Urban centres located within Thabo Mofutsanyana District

Mantsopa	Setsoto	Dihlabeng	Nketoana	Maluti A Phofung	Phumelela
Hobhouse	Clocolan	Rosendal	Lindley	Kestel	Vrede
Ladybrand	Ficksburg	Paul Roux	Arlington	Harismith	Warden
Excelsior	Marquard	Fouriesburg	Petrus	Qwa-Qwa	Memel
Thaba Patchoa	Senekal	Clarens	styn Reitz	Tshiame	

Bethlehem, Ficksburg, Harrismith, Vrede, Memel, Phuthaditjhaba, Senekal, Reitz and Ladybrand constitute the main economic centres within the district.

The above identified urban centres also serve the surrounding rural areas.

Thabo-Mofutsanyana district municipality enjoys high levels of connectivity to other districts, provinces within South Africa, as well as to airports

and harbours.

The N3 that links the Gauteng Province with the Kwazulu Natal Province, passes Warden and Harrismith in the north eastern part of the district. The N1 road borders the west of the district for a small section within Setsoto local municipality. The N5 road traverses the central part of the district from west to east, linking the N1 (at Winburg in Lejwelepurtswa district) with Harrismith via Senekal, Paul Roux, Bethlehem and Kestell. The R26/R711/R712 primary roads also constitute a major roadlink on the eastern border of the district linking Hobhouse, Ladybrand, Clocolan, Ficksburg, Fouriesburg, Clarens, Phuthaditjhaba with Harrismith. Ladybrand links the district with the N8 route, which links Kimberley with Lesotho via Bloemfontein.

Airfields are located in a number of towns throughout the districts, namely Ladybrand, Ficksburg, Bethlehem, Harrismith and Vrede.

Railway connections within and to the outside of the district are well established. In this regard, Harrismith provides an important link with the rail line between Gauteng and Kwazulu Natal. In this regard, the interprovincial rail freight arterial line (electric single railway track) from Kroonstad to Ladysmith via Betlehem and Harrismith has reference. The Bloemfontein to Bethlehem via Ficksburg secondary main line (single track and diesel operated) is another major rail freight arterial line servicing the district. Branch lines located in the district include Heilbron - Arlington, Standerton (Mphumalanga) - Vrede, Arlington - Marquard, Betlehem - Balfour North (Mphumalanga) via Reitz, Harrismith - Warden.

Border posts at Ladybrand, Ficksburg, Fouriesburg and Phuthadijhaba connects the district with the Kingdom of Lesotho.

Land use in the district is primarily agricultural in nature. The district is also an important tourism destination due to spectacular scenic beauty of the Drakensberg and Maluti mountain ranges, as well as the Golden Gate Highlands National Park. Thabo Mofutsanyana is well known for several tourists' attractions and destinations and also features a variety of annual festivals. These annual includes among others the following:

Fouriesburg: Surrender Hill Marathon in February and the Rose Show in October.

Qwaqwa: Basotho Cultural Village traditional workshop and Family Day celebration in March

Ficksburg: Easter Festival at Rustlers valley in April and the Cherry Festival in November.

Bethlehem: Air show in May and the Hot Air Balloon competition in June.

Harrismith: Free State Polo championships in May and the Berg Bohaai in October.

Due to its regional characteristics, the main industries the district thus focuses on are agric-beneficiation and tourism development.

Vision

To create integrated, self-reliant and sustainable communities throughout the Thabo Mofutsanyana highlands, with financially viable, participative and developmental local municipalities.

Mission

Continuously improving and developing living conditions of our communities by providing efficient and effective bulk services and create a conducive environment for business opportunities and job creation.

Strategic Objectives

Thabo Mofutsanyana District Municipality has adopted Strategic Objectives that will support its programmes to meet the 2012-2016 government priorities. These key priorities are as follow:

- Sustainable infrastructures
- Local Economic Development, Job creation and Tourism
- Agriculture and Rural Development

- Social Development, Sports, Arts and Culture
- Good Governance and Community Participation
- Financial viability



Introduction

As the first step of the process of formulating an IDP it is necessary to analyse the current situation in order to identify the needs and problems to come up with priority issues within the municipality. The priority issues should reflect the needs of communities within the municipality as well as the municipal needs and problems.

The methodology followed by the district municipality during the analysis phase was adopted from the methodology set out in the IDP guidelines. The establishment of a steering committee (mayoral committee, heads of departments) and a representative forum from local municipalities, district level trade, farmers and labour unions, traditional leaders and district level NGOs were the first step in starting with the process.

The steering committee takes a leading role in terms of planning for the process, considering comments and inputs from various stakeholders, also making content recommendations and is responsible for preparing, facilitating and documenting the process. The representative forum represents the interest of the constituency, provides an organisational mechanism for discussion,

negotiation and decision-making and ensures communication between different stakeholders within the municipality.

Demographic Profile

A huge problem exists with the demographic and socio-economic information that are available and have been used as baseline information in planning over the last few years. Although in many instances statistics from the census of 2011, and the Community Survey are used, additional information was cited from relevant reports.. Baseline information is

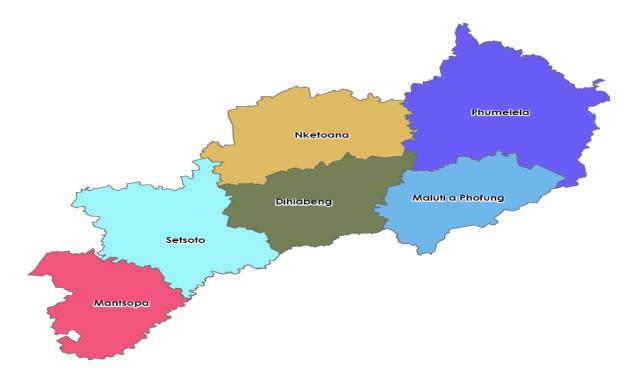
General Population Statistics

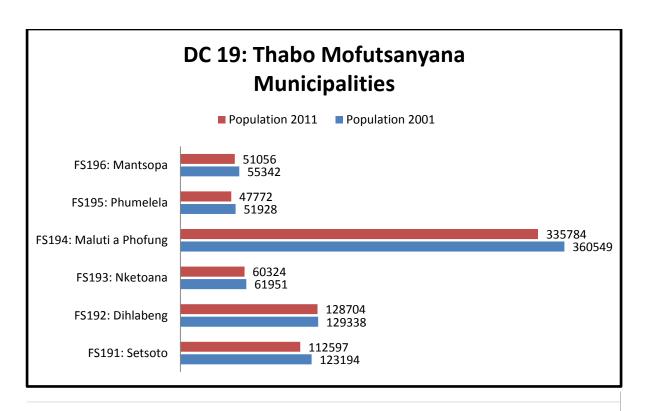
General statistics on total population distribution identified the following specific geographic areas (district and local municipalities) with population totals, indicated in relation with Thabo Mofutsanyana District Municipality and its local municipalities:

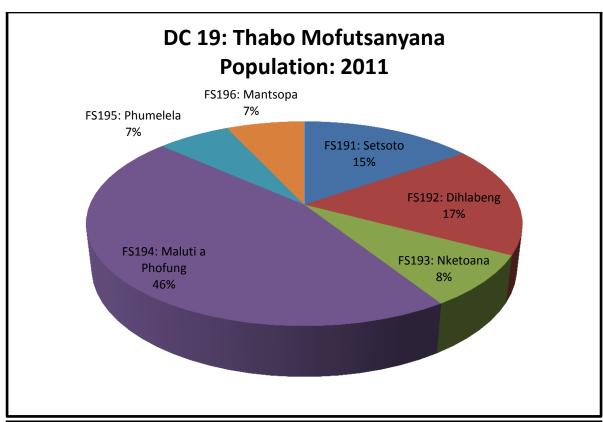
Thabo Mofutsanyana in the Provincial Context

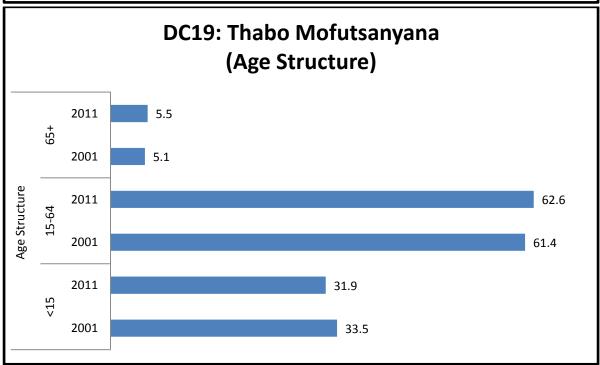


ThaboMofutsanyana Local Municipality Boundaries

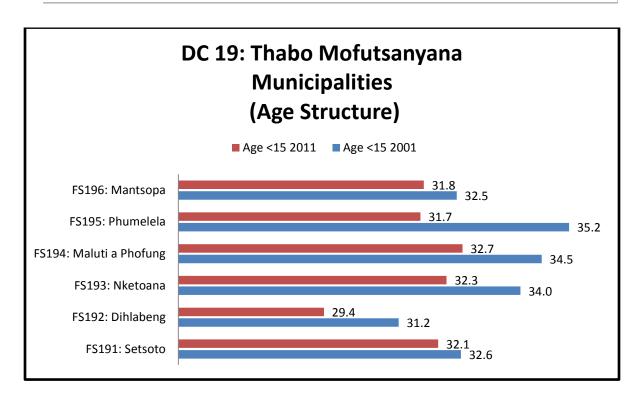


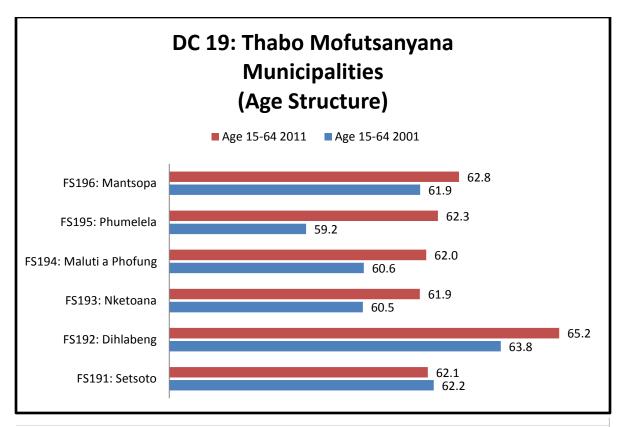




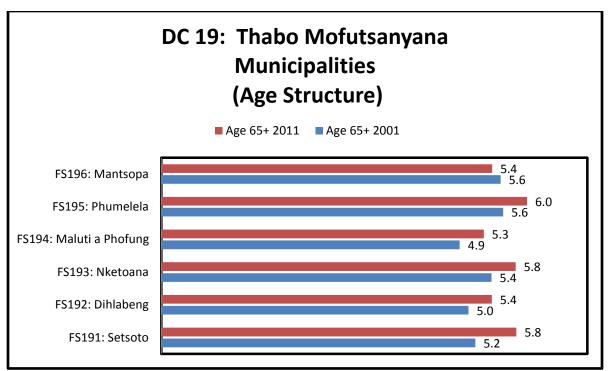


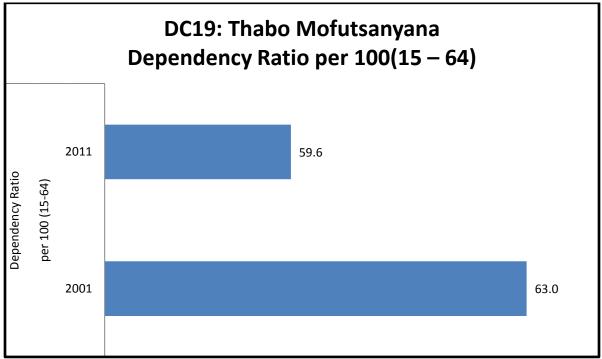


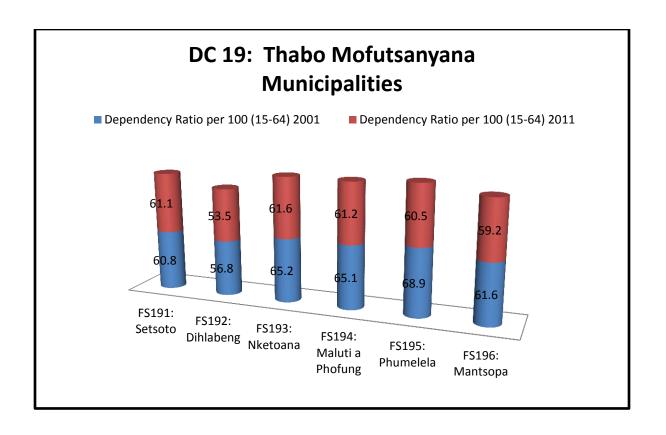


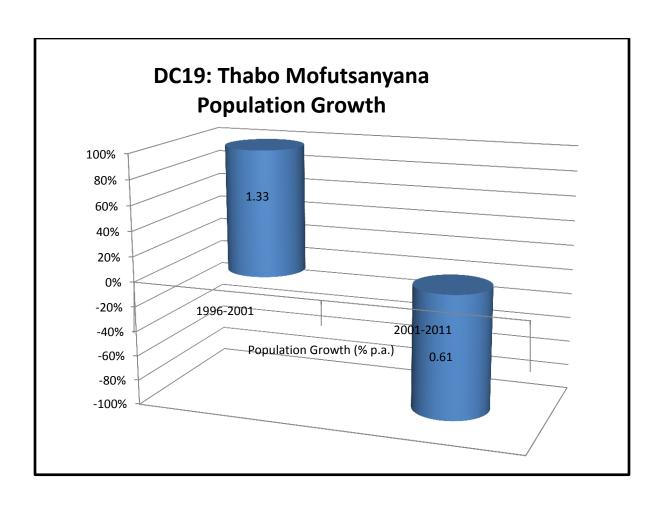


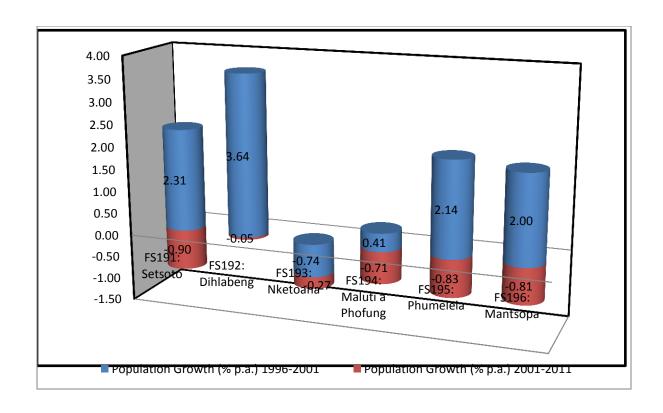


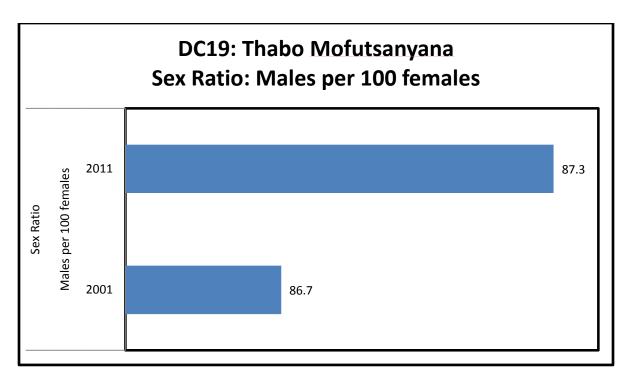


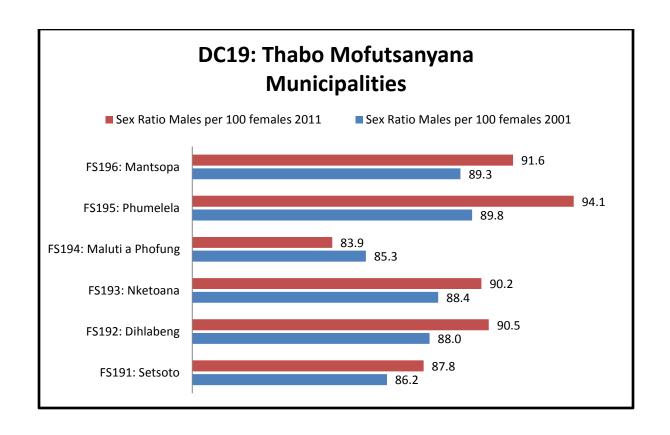


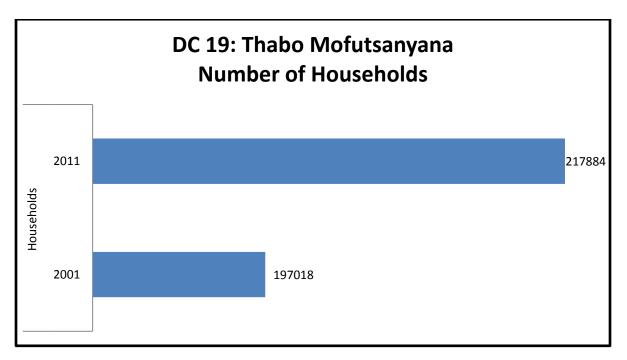


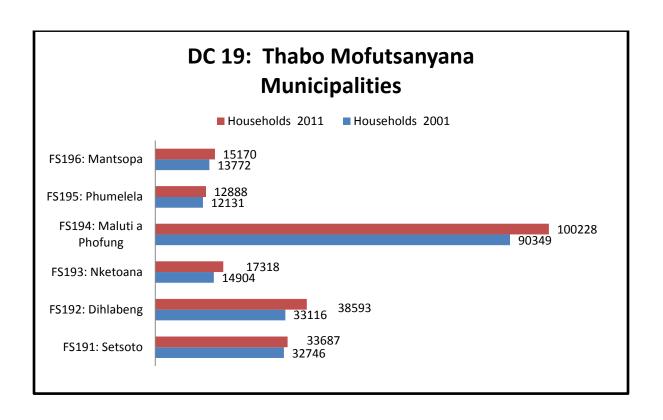


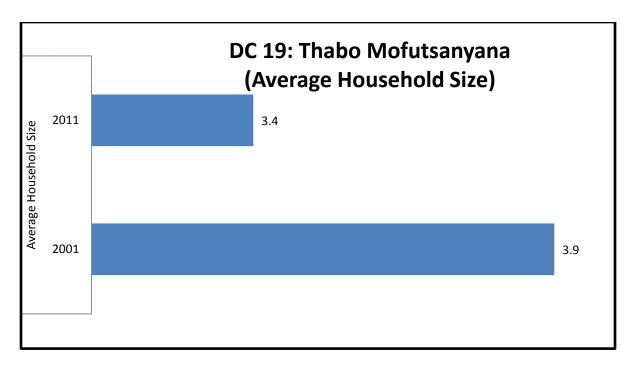


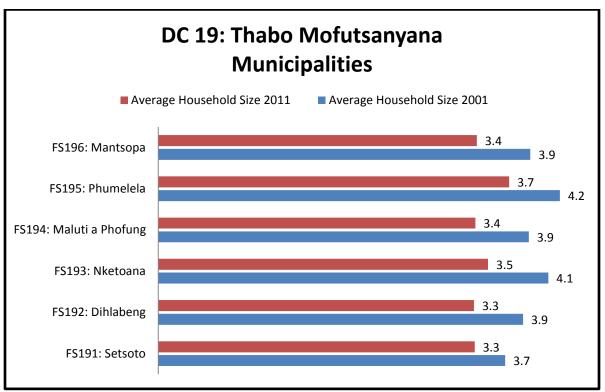


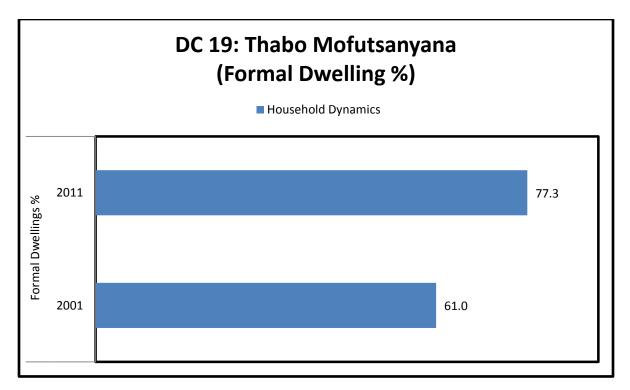


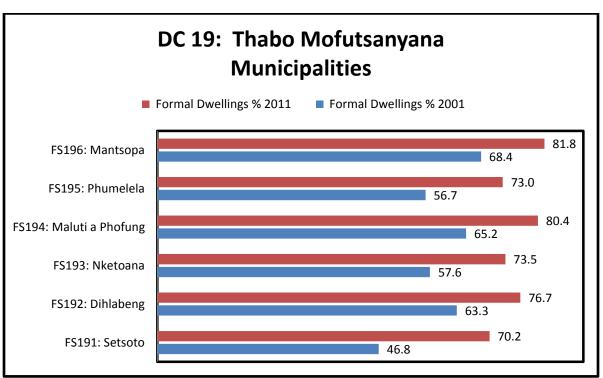


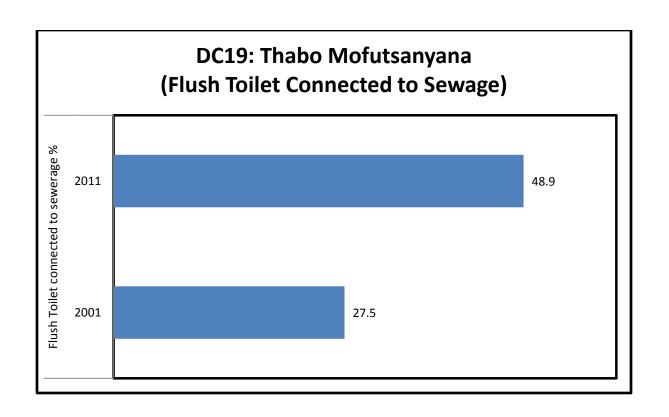


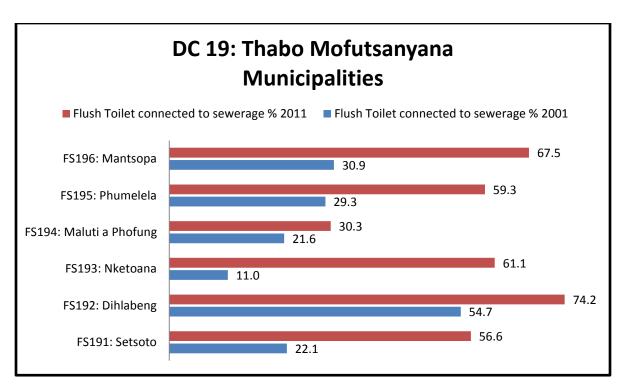


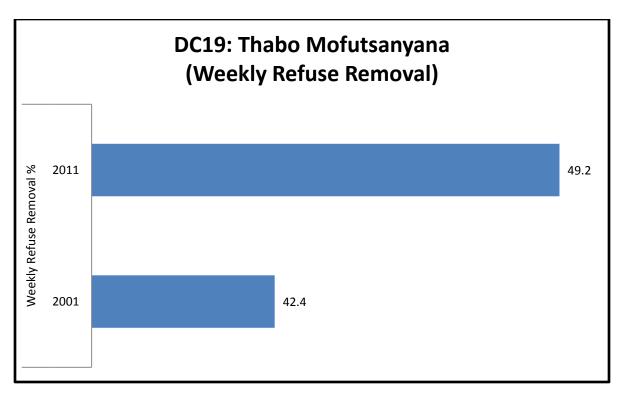


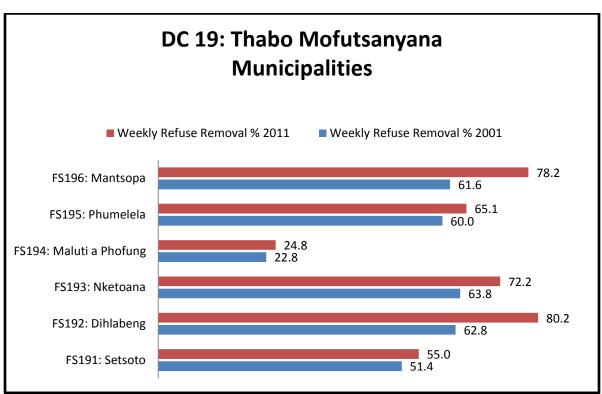


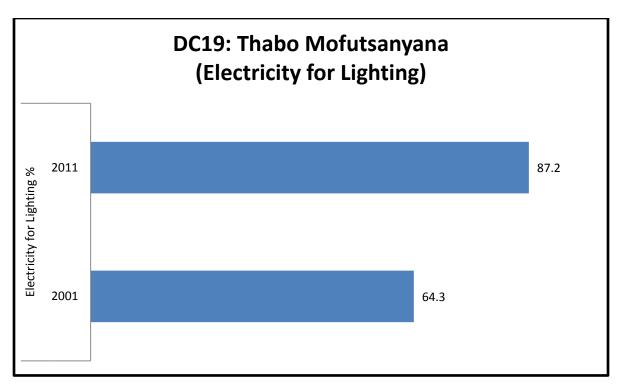


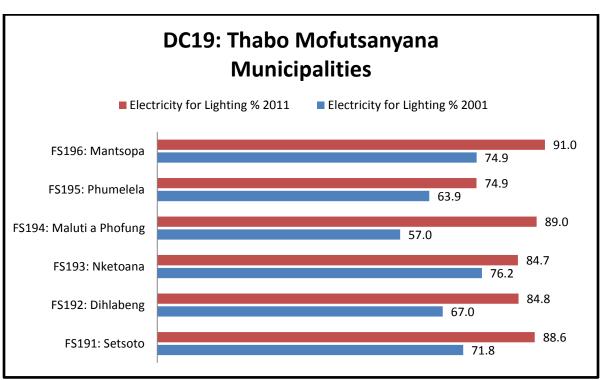


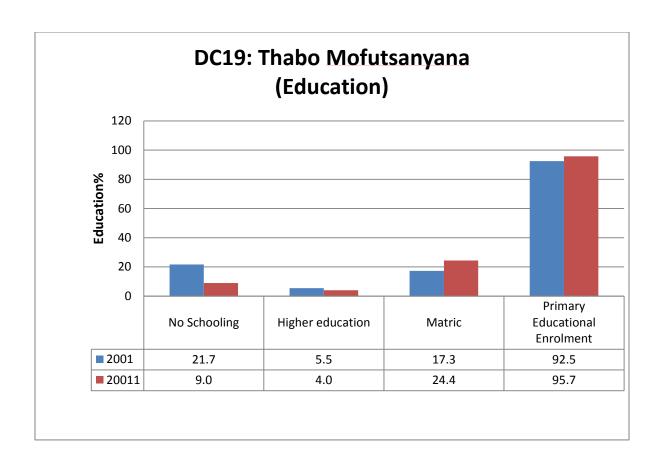


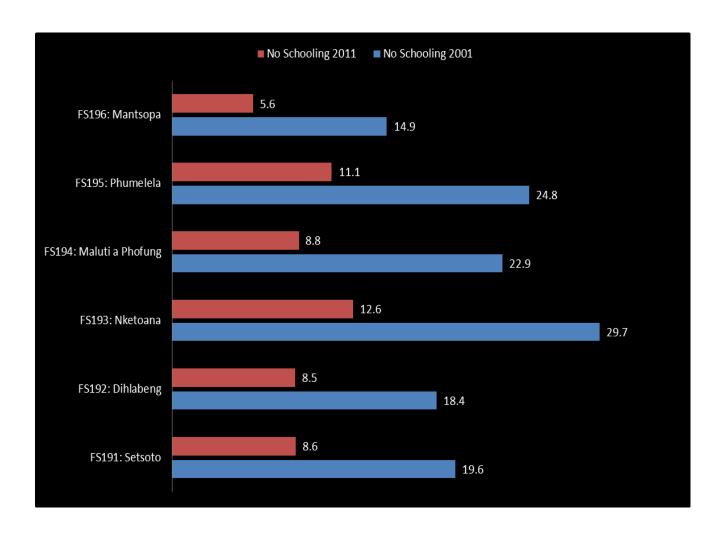


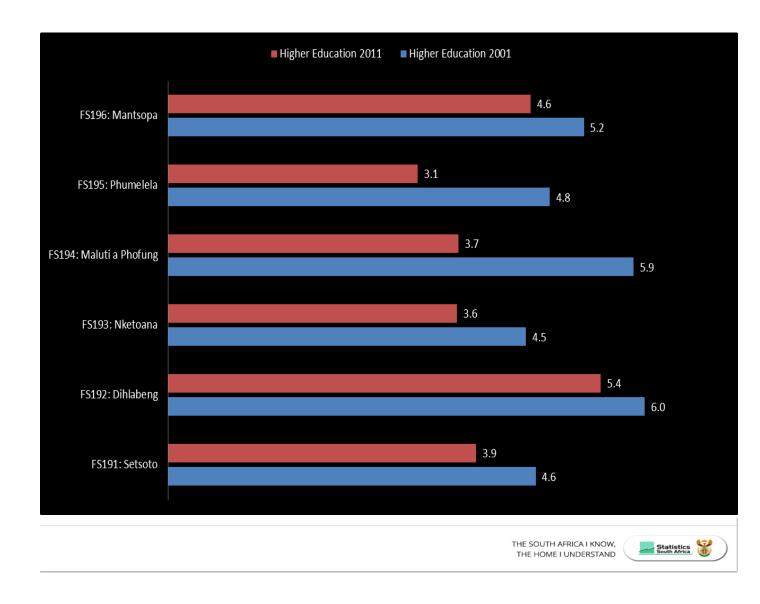


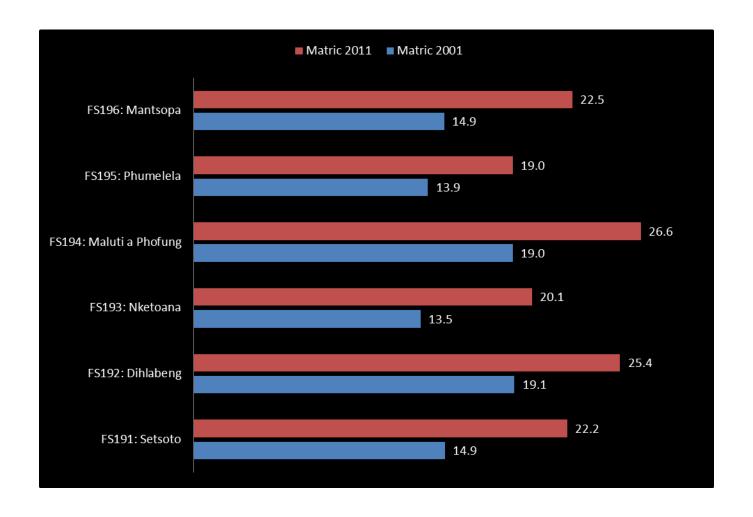


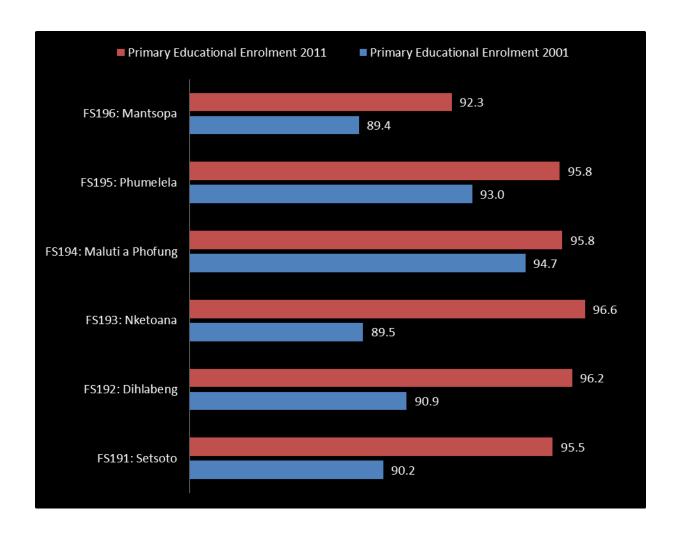












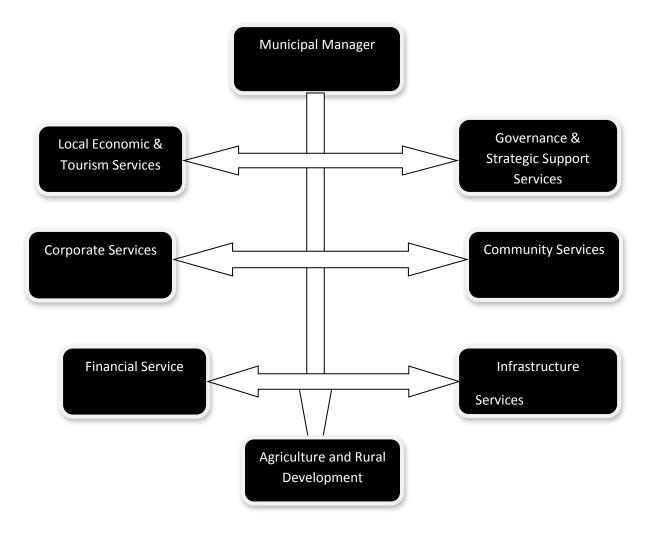
Allocated Powers and Functions

The allocated powers and functions to Thabo Mofutsanyana District Municipality in terms of the Local Government Municipal Structures Act No. 117 of 1998 are as follows:

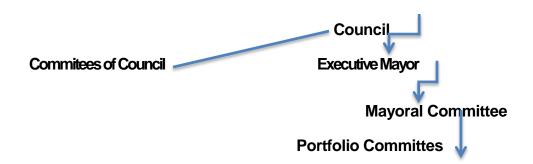
- a. Integrated development planning for the district municipality as a whole, including a framework for IDP for the local municipalities within the area of the district,
- b. Bulk supply of water that affects a significant proportion of municipalities in the district,

- c. Bulk supply of electricity that affects a significant proportion of municipalities in the district,
- d. Bulk sewerage purification works and main sewage disposal that affects a significant proportion of municipalities in the district,
- e. Solid waste disposal sites serving the area of the district municipality as a whole,
- f. Municipal roads which form an integral part of a road transport system for the area of the district municipality as a whole,
- g. Regulation of passenger transport service,
- h. Municipal airports servicing the area of the district municipality as a whole,
- i. Municipal health services servicing the area of the district municipality as a whole,
- j. Firefighting service servicing the area of the district municipality as a whole,
- k. The establishment, conduct and control of fresh produce markets and abattoirs serving the area of the district as a whole,
- 1. The establishment, conduct and control of cemeteries and crematoria serving the district as a whole,
- m. Promotion of local tourism for the area of the district municipality,
- n. Municipal public works relating to any of the above functions or any other function assigned to the district municipality
- o. The receipt, allocation and if applicable the distribution of grants made to the district municipality,
- p. The imposition and collection of taxes and duties as related to the above functions or as may be assigned to the district in terms of the national legislation.

Administrative Structure



The political stucture of the district is as follows:

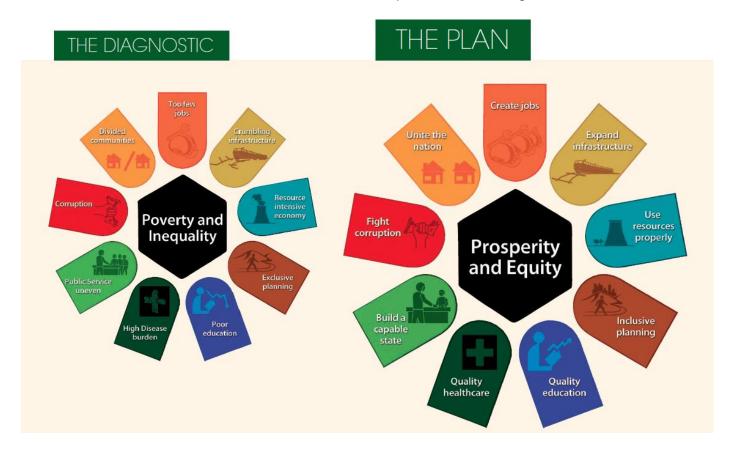


Priority Issues

Thabo-Mofutsanyana District Municipality has designed its priority issues to be in line with the National Development Plan, and the Free State Growth and Development Strategy.

IFRASTRUCTURE AND ERVICES	ECONOMIC DEVELOPMENT AND JOB CREATION			
Water	SMME development			
Sanitation	Tourism development			
Electricity	Industrial Development			
Waste management	AGRICULTURE and LAND DEVELOPMENT			
Roads, streets,	DEVELOT MENT			
ormwater	Agricultural Development			
Land development	Land Use Management			
Transport, Safety and ecurity	Land reform and restitution			
scurity				
COMMUNITY SERVICES	INSTITUTIONAL DEVELOPMENT			
Municipal Health	Institutional development			
Environmental	Corporate governance			
nanagement Disaster management	GOOD GOVERNANCE AND COMMUNITY			
Disaster management	PARTCIPATION			
Education	Development Planning			
Arts and Culture	Community Participation			
Sport				
	FINANCIAL VIABILITY			

Priority issues for the district are broad areas for development. The detail problems and needs within each of these statements are elaborated upon in the following section.



Current Realties

Each priority issue has been studied in-depth to get to the real or core issues that local municipalities have with the priority. Below the core issues of each priority issue is listed followed by a description of the trends and causes of problems experienced with the issues. It is clear from the description that priorities are closely linked and integrated. For the sake of order it was necessary to strategically group priority issues into development themes.

Infrastructure and Services WATER

Core issues

The District Municipality is not a water authority despite its rural nature and topography. It does not receive Municipal Infrastructure Grant (MIG) and thus it is diabled to assist with bulk provision of water.

- Availability of funds from the MIG and RBG.
- Service payment levels at locals to maintain infrastructure is low.
- Service maintenance
- Available capacities both human and capital at locals
- Supply rivers polluted by waste and allien grass and trees...

Trends, problems and causes

Majority of urban areas have individual erf connections. Rural areas are poorly serviced in terms of water and many farm workers have to walk long distances to a water source.

Bulk water in the district is in most areas sufficient except Phumelela, Nketoana, Maluti-a-Phofung and Setsoto. Supply systems are not always adequate. Water treatment facilities are very rudimentary in some areas where quality is not guaranteed to meet standards. Water quality has drastically improved in Maluti-a-Phofung, and Nketoana Municipality water quality has also improved. Small municipalities lack personnel, resources & finances to operate and maintain bulk & internal water supply systems effectively.

The challenge in terms of water for the municipality is to provide affordable services and infrastructure with the limited resources available. In some cases (especially rural areas) the distance to communities are too large to provide an affordable water network.

SANITATION

Core issues:

- Disparities in provision of sanitation due to topograhy
- Lack of sustainable and affordable systems

- Environmental risk
- Services maintenance

Trends, problems and causes

Huge imbalance existed between previously advantaged and disadvantaged areas. 58% of all residents in Thabo Mofutsanyana District Municipality did not have an acceptable sanitation system (above VIP). The predominant system in the area was VIP and buckets, but in many instances VIPs cannot be provided due communities' rejection of same .The MIG injection for bucket eradication completely changed the situation since 2005. All municipalities except Mantsopa, and Nketoana reported that they have eradicated buckets.

A waterborne system is mostly acceptable and required although it is least feasible and affordable to provide. Low or zero water usage systems are acceptable by most communities and especially viable for rural areas.

The district municipality has provided VIP systems for rural areas in the past in cooperation with DWAF. There is a concern, however, that the investment is made in favour of farm owners and that farm workers do not benefit that much.

No regional sewerage treatment works exists and most towns have their own facilities, many of which require upgrading. Small towns lack personnel, resources & finances to operate and maintain bulk & internal sanitation systems effectively. Some purification systems are a threat to the environment and urgent attention need to be given to these.

ELECTRICITY DISTRIBUTION

- Service delivery in terms of municipal networks
- Farms owned by Black farmers not serviced well
- Maintenance of networks owned by local municipalities.

Trends, problems and causes

Electricity is seen not as essential for survival, but it is regarded as an important service to alleviate poverty.

Eskom is the sole provider for the region, although there is not a uniform distribution service as most municipalities buy from Eskom and then provide it to the different communities. Electricity provision and distribution through the area is generally good with little shortcomings (70-80%.) There are still imbalances in the provision of electricity as there are previously disadvantaged areas without electricity.

Power failures are common, especially during thunderstorms, due to weak networks and limited infrastructure such as sub stations.

There is no electricity generating facilities operating at the moment, but Dihlabeng has completed its small scale water driven facility. A project to generate hydro-electricity is currently operational in the Axle River in Dihlabeng and will provide some electricity to Bethlehem. The District has resolved to provide solar energy, and solar projects where possible.

WASTE MANAGEMENT

Core issues:

- Management of dumping sites
- Management of waste
- Regional facility
- Unlicenced landfill sites

Trends, problems and causes

Local Municipalities currently provide refuse collection and disposal services in all towns. Large towns were able to comply with legal requirements and standards but smaller towns mostly do not comply (waste disposal sites)

The Structures Act requires from a District Municipality to become responsible for regional waste management, but it is still uncertain what it entails. There are currently no regional waste disposal facilities and it is indicated that such a facility might be required in the near future. It will also be the district municipalities' responsibility to make sure that waste disposal facilities and the management thereof comply with legislation.

Recycling of waste is not done widely or on a large scale. In future it will be necessary to investigate and implement cost effective ways to recycle waste. Community projects

have been established in each municipality with the assistance of the Department of Environmental Affairs.

ROADS, STREETS, STORMWATER

Core issues:

- Responsible authorities
- Availability of funds
- Road maintenance
- Stormwater planning

Trends, problems and causes

The National and Provincial roads are considered the most important to maintain as it links provinces and serve an important role to distribute goods and services in the region. N5 route between Harrismith & Winburg, R26 Johannesburg to Bethlehem to Ficksburg is of great concern as these roads are in a poor condition, but they carry a large percentage of the traffic through the area. The provincial government is attending to the problem.

The primary road network (provincial primary, secondary & tertiary) is sufficient, but it is not well maintained. The condition of roads currently affects several services (i.e. education, health, safety as well as tourism). Especially rural areas and farm workers and farmers are suffering as a result of this. The road between Kestell and Reitz is in bad shape because of non maitainance.

There is uncertainty as to responsibility for road maintenance and traffic control in the area. The amalgamation of local authorities and the wall-to-wall municipalities has brought about changes in boundaries and responsibilities. At this stage it is not clear.

The provision of streets and stormwater in urban areas and the maintenance thereof have been widely neglected due to the declining budgets of municipalities and the low priority it was given over the past 5 to 6 years. The condition of streets is worsened by a lack of proper stormwater and sidewalks planning, especially in townships. Streets in townships were not designed for cars and it creates a problem due to the fact that more

and more people own cars. The general feeling is that road construction methods should be used that will require lower maintenance costs, such as paving.

The realignment of the N3 and N5 in terms of the Harrismith logistics Hub will have a profound economic impact on the region and it is a request that the department reconsiders the plan to realign the roads.

HOUSING

Core issues:

- Influx and rural housing conditions
- Land and ownership
- Services infrastructure provision
- Role of the Local and District Municipalies in human settlement
- Criteria for housing provision
- Incomplete housing structures

Trends, problems and causes

Most urban areas experience a drastic housing backlog due to influx from rural areas. The provision of housing closely links with the provision of services and places tremendous financial pressure on local municipalities. Suitable land for new development area is often a serious problem. Local Municipalities struggle to maintain their revenue base due to non-payment of services. The result is that municipalities cannot afford to expand their services.

Informal settlements are sometimes situated in areas, which are difficult to upgrade (i.e. flood areas and private property). This makes it costly and also leads to uncertainty and unhappiness. There have been some discrepancies in the past with the allocations of subsidies. Strict control over the allocation of subsidies is necessary and qualification for subsidies should be made very clear to all. It was felt that the district municipality should play a coordinating role in the allocation of housing subsidies.

The housing situation of rural farm workers is cause for serious concern and is often the reason for influx to urban areas. The housing needs of farm workers are directly linked to ownership. There is still not a uniform solution to the problem and continuous

negotiations and talks should be held between local authorities, farmers and farm workers.

CEMETERIES

Core issues:

- Provision of more cemeteries and lack of land
- Proper care of cemeteries
- Paupers burials
- Increased death numbers

Trends, problems and causes

At most towns the existing facilities are not sufficient for the medium to long term. There is also not a regional cemetery that can be used by anyone in the district. Cemeteries in townships not sufficient for short term and new areas for cemeteries should be allocated urgently.

In many cases fencing of cemeteries is needed to limit vandalism.

Paupers' burials are increasing and placing a financial burden on municipalities. The District has been shown to be the area where the greatest number of death occurs, but not due Aids.

TELECOMMUNICATION

Core issues:

- Provision of service in less developed areas
- Non-functioning of mobile handsets in some areas

Trends, problems and causes

Telephone services are available to most people in some form (Telkom or cellular). Most new residential areas have not yet been serviced with telephone lines from Telkom. In general it is not such a high priority as many people have access to telephones in the form of cellular. The District has resolved to use wifi services for its benefit and coommunities around its headquarters.

The lack of telephones on farms for farm workers is a problem when emergencies arise. The cellular network in rural areas is also not enough to overcome this problem, as the cellular network does not yet cover many areas.

AGRICULTURE AND RURAL DEVELOPMENT

LAND DEVELOPMENT

Core issues:

- Proper planning
- Town planning schemes
- Eradicating discrepancies of the past

Trends, problems and causes

In most cases land is available for further development, but in some cases municipality will need to obtain more land. Suitable land will be identified through the IDP process.

Standardized town planning schemes are needed for each municipality to combat haphazard planning. Buffer zones still exist in many towns and physical constraints make it difficult to integrate former black and white areas.

Most municipalities do not have new policies on land development yet

AGRICULTURAL DEVELOPMENT

Core issues:

- Local processing and SMMEs
- Decline in agricultural sector
- Small scale farming
- Skills development
- Marketing

Trends, problems and causes

Thabo Mofutsanyana District (Eastern Free State) is regarded as one of the most fertile areas in the Free State and consequently one of the most productive agricultural areas. The agricultural sector does, however, experience serious financial strain with high production costs. Natural and other disasters contribute to the poor state of the sector. Another detrimental factor is the poor state of roads and transportation with trains is limited.

The sector is still dominated by white farmers, but the government and commercial farmers are putting in an effort to build capacity with previously disadvantaged people. Funds to buy land for emerging farmers are often not enough to also fund equipment and tools. The slow pace of land reform hampers the inclusion of black farmers within the sector. Although support is available, emerging farmers experience a problem in accessing information and support from the Department of Agriculture. People need on the ground training and constant monitoring. It was felt strongly that farms should only be sold to people that are really interested in farming and strict criteria should be used to identify emerging farmers. Support programmes that will be to the mutual benefit of commercial and emerging farmers should be investigated and implemented.

Recent commonage and small scale farming developments proved not to be successful due to lack of commitment, management and other skills. Commonages are in many instances to big for effective management and the management structures for commonages are not functioning properly due to a number of reasons.

Agri-processing is virtually non-existent, especially on a large scale, although the region has a good potential in relation to future markets.

Farm lay-offs result in influx into towns and has an economic and social impact on towns. It leads to higher unemployment and higher dependency on civil services provided by the municipality. Farm lay-offs are in many instances caused by uncertainty with labour laws as well as the decline in the agricultural sector.

LAND REFORM

Core issues:

- Lack of proper programme
- Emerging farmers
- Management of commonages

Trends, problems and causes

Almost all the land in Qwa-Qwa rural is state owned or tribal land. The land is not managed well as there is no leadership or coordination from Department of Land Affairs and Rural Development or the Department of Agriculture.

There are very few emerging farmers in the Thabo Mofutsanyana area and they are finding it difficult to improve their positions. Commonages are not managed well and unsustainable practices have a detrimental effect on the commonages. It is felt that support in managing commonages is available, but there is no land to increase the commonages.

Land Reform projects should be economically sustainable and targeted at people that want to make a success of it.

JOB CREATION AND TOURISM Development

TOURISM DEVELOPMENT

Core issues:

- Marketing
- Training
- Financial assistance

Trends, problems and causes

The Eastern Free State very well known for several tourist attractions and destinations and are also well known for a wide variety of annual festivals. Tourism mostly focuses on the environment and attractive scenery with the focus of most tourist attractions on eco-tourism and adventure tourism. The marketing of the area should be improved.

Previously disadvantaged people are not generating income from tourism yet. Very little training has been provided to also accommodate cultural tourism and to promote the informal market. Disadvantaged peoples' awareness of tourism and how to exploit the market is poor.

The District Municipality has very limited capacity in terms of personnel and funds to provide the support for these people to get involved in the tourism sector. People have the skills, but funding and training to produce good quality products lack. Another problem people face is that resources such as clay have been exhausted. Furthermore, products and services are not marketed.

The overall feeling is that a good marketing campaign that focuses on cultural tourism should be undertaken, but first structures on ground level should be organized. The marketing strategy should involve local people. Free State Tourism has rebranded the tourim routes in the province, and the District falls under the Eagles Route and part of the Cheetar Route. The Eagles Route is described as 'Every bit as majestic as the eagles that glide over the Northern Drakensburg peaks, the Eagle Route is a little piece of heaven for tourists. Whether you're in the mood for a guiet retreat in the countryside or an invigorating taste of local life and culture, you'll find the Eagle Route in the Thabo Mofutsanyane district a true feast for the senses. Spanning the Free State's southern border with Lesotho, the route runs from Ficksburg to Harrismith through some of the most picturesque landscape in the country - including the famous 'Cherry Region'. Along the way it takes in majestic mountain views, interesting historical monuments, pristine nature reserves and fascinating towns. Whether you're an outdoor enthusiast or a culture vulture, there's plenty to see and do: from dinosaur fossils, rock paintings and arts & crafts to ski slopes, horse trails, hot air ballooning and 4X4 trips.

The towns to explore on the Eagle route are:

- Ficksburg
- Fouriesburg
- Clarens
- Phutaditihaba
- Bethlehem

The Cheetah route begins at Ladybrand –Mantsopa Local Municipality and it described thus' **LADYBRAND**, your last stop on the Cheetah Route, is a fascinating agricultural town with a colourful history. Step back into the past with a visit to The Stables, a great rock shelter used by the Boers to stable horses during the Basotho War of 1858. Another natural landmark is the Cave Church (also known as the Rose Chapel), a hollow sandstone outcrop that was Anglican missionaries' first place of worship in the area. It is also an important pilgrimage site for Africanist

churches who bring offerings to the ancestors here. The nearby Modderpoort (Lekhalong la Mantsopa) and the grave of the legendary BaSotho prophetess Anna Mantsopa Makhetha are another must. The township of Manyatseng, situated on Ladybrand's northern outskirts, was where a number of Basotho nationals from Lesotho took refuge a few years ago when violence erupted in neighbouring Lesotho. If you fish, try the well-stocked 2ha Amohela Ho Spitskop dam and adjacent deep water quarry for rainbow trout, black bass and carp. If you're lucky, you'll be able to catch the unforgettable Vintage Tractor Fair at nearby Clocolan. Clocolan is also where you'll find the prestigious Prynnsberg Heritage Home, Highlands Essential Oils, the Angora Rabbit Farm and the Ben Nevis Cherry Wine Farm – the only cherry wine-producing farm in the eastern Free State.

INDUSTRIAL DEVELOPMENT

Core issues:

- Marketing
- Incentives
- Financial assistance
- Local development projects

Trends, problems and causes

The region does not have a strong industrial base but it does, however, have excellent potential and infrastructure to improve its economic base. The reasons why there are a limited number of significant industries is the general lack of incentives from Local Municipalities, the lack of proper infrastructure (limited research has been done) and the over-subsidization of the past has made the attractiveness of the area in comparison with other areas closer to markets less.

Another problem is that the area is not marketed as a potential industrial core. Again it is because of a lack of incentives and limited investigations in what the need of industries and the potential of the area are.

The establihment of the Harrismith Logistics Hub will inject the required growth of industries and markeing of the area,

The establishment of the Thabo-Mofutsanyana DM development Agency funded by the IDC as a driver of economic development in the region will assist in the problem areas identified.

SMME DEVELOPMENT

Core issues:

- Marketing
- Training
- Financial assistance and markets
- Spatially based business development
- Local development projects

Trends, problems and causes

The region has a strong SMME base and excellent potential and infrastructure to improve its economic base. The reasons why there are a multitude of SMMEs is that they are being registerd for the sole purpose of being business. No training takes place in those instances, and most are sole traders. The co-operatives movement will be encouraged and trained. Business will be directed to these form of entities. Mining will also be supported by this District as it will create a number of jobs. The EPWP will be encouraged in infrastructure projects as this has been shown to create jobs.

The establishment of the Thabo-Mofutsanyana DM development Agency funded by the IDC as a driver of economic development in the region will assist in the problem areas identified. The services Seta together with other SETAs has already embarked on training SMMEs in the region.

Social and Community DevelopmentHEALTH CARE, AND MUNICIPAL HEALTH SERVICES

Core issues:

- Financial constraints
- Accessibility of health services
- Pilot area for National Health Insuarance
- Proper coordination
- Uninformed communities
- Community campaigns

Trends, problems and causes

The existing regional facilities (level 2 hospitals) are situated in Bethlehem and Phuthaditjhaba respectively. The third one in Mantsopa(Ladybrand) is under construction. The Manapo hospital in Qwa-Qwa has been nominated as a pilot sie for the National Health Inuarance. This will greatly assist in setting standards for other hospitals. Urban areas are mostly serviced by clinics and health care centers, whilst rural areas are serviced by mobile clinics. There are 69 Primary Health Care Clinics in the district. In most small towns a 24-hour service is not available. Altogether, there are 18 functioning mobile clinics providing basic primary health care services at weekly to monthly intervals at more than 1000 points throughout the district. The mobile clinic service is still not adequate, as it does not cover all areas, e.g. Marquard.

Animal health care is also of great concern especially in townships where animals such as cattle and sheep are kept in people's erven.

Serious illnesses such as HIV/AIDS affect the lives of many people. Not all towns have ARV centres. In many instances people are still reluctant to talk about the disease and its effects.

Uncertainty about responsibility and merger of staff – not certain about boundaries - lack of standard geographical information (GIS) that can be used to track down accidents

DISASTER MANAGEMENT

Core issues:

- Lack of sufficient funds
- No funtional District Disaster Management Centre.

Trends, problems and causes

Very few municipalities have plans in place and some have proper disaster management plans. Municipalities do not receive funds for disaster management any more from the provincial government and do not have the funds in their own budget to make provision for it. Furthermore it is difficult for municipalities to plan in isolation. An integrated approach headed by the district municipalities where all role players can get involved should be followed. The Disaster Management Plan prescribed by legislation will have to be formulated as soon as possible as the District framework already exists.

EDUCATION AND TRAINING

Core issues:

- Financial constraints
- Current level of education
- Illiteracy
- Entrepreneurship development
- Skills Development
- Bursaries

Trends, problems and causes

Although there are many high level skilled people in the district, but lack formal employment. The lack of a relevant career guidance path leads to limited practical experience and relevance for school leavers. The quality of education in the district varies from school to school, but the majority of schools achieve low pass rates yearly

Existing tertiary facilities are situated in Bethlehem, Harrismith and Phuthaditjhaba. The Maluti FET College anticipates to open a satellite in Ficksburg. Most courses are practically orientated and students struggle to practice what they have learned since employers have not fully played their role in pracical provision. The Office of the

Premier, the Distric Executive Mayor and some SETAS notably the Services SETA are assisting in this regard.

There exists a high level of illiteracy amongst community members, particularly amongst adults. There is limited access to ABET programmes although these courses are provided all through the area. Another cause for concern is that there are very limited opportunities for formal training as far as entrepreneurship development is concerned. The opportunity to develop a private tourism school in Clarens exists.

The lack of cooperation between tertiary institutions and the private sector for practical experience for students (internship) should be addressed. It should be compulsory to institute a proper workplace skills development plan.

Municipalities through the office of the Executive Mayors/Mayors offer limited bursaries to deserving students. This is supplemented by the Office of the Premier. Business in the District should contribute.

There is a need for a database of skills that are available in the district and for information centres where people can access information on job opportunities.

ENVIRONMENTAL MANAGEMENT AND CARE

Core issues:

- Health conscious community
- Increased levels and concentration of waste and pollution
- Rapid urbanization and migration patterns
- Conversion of natural habitats and degration of the ecosystem
- Conservation areas
- Environmental capacity building, training, awareness and empowerment.
- Waste removal

Trends, problems and causes

Eastern Free State area is rich in natural resources and is seen as one of the most beautiful parts of the country. A large number of environmentally sensitive areas (i.e. dams, rivers etc.) exist which should be protected at all costs. Unfortunately there is

currently very little coordination between different government departments involved with environmental management. Municipalities have not yet taken any responsibility to make people aware of their own responsibility to combat environmental threats.

A number of environmental risks exist. They include:

- High levels of air pollution around towns caused by wood and coal fires.
- Cutting down of trees also decrease natural air filters.
- Uncontrolled dumping of refuse and littering further contributes towards pollution.
- The poor management of sanitation systems poses a serious health and environmental risk.
- Overgrazing causes erosion, especially commonages cause a great problem
- Veldt fires damages biodiversity and leads to erosion and air pollution.
- Damage to habitat and biodiversity
- Protection of heritage sites
- Climate and air quality
- Overuse of normal electricity, and slow convertion to solar/natural energy use
- Role of women, and youth in environmental management and development.

To sufficiently combat pollution and care for the environment people should adopt a culture of caring for the environment and making use of sustainable ways to earn a living.

SAFETY AND SECURITY

Core issues:

- Traffic management
- Traffic control
- Centralised control room

Trends, problems and causes

The highest levels of crime are experienced in townships. The safety of farmers and farm workers are a concern. Stock theft is a major problem, especially along the border of Lesotho.

In most towns CPF's are established, but the community is not aware of the new legislation regarding the Community Policing Forums. The involvement of the community in combating crime is very important and should be encouraged through various mechanisms that include the CPF.

There is confusion about powers of local and provincial traffic officials. Local officers patrol provincial/national roads, but fines are paid to the provincial office and the local municipality is not remunerated.

SPORTS AND RECREATION

Core issue

- Proper facilities
- Access to facilities
- Community Games
- Database of sport codes

Trends, problems principles

Not all communities have access to sport and recreation facilities. In many cases the facilities are dilapidated and not well maintained. A variety of sports activities should be catered for.

WOMEN, CHILDREN, YOUTH, AND THE CHALLENGED

Core issue

- Proper care facilities
- Access to government services
- Violence against women, children and the vulnurable
- Drugs and alcohol abuse by youth
- Teen pregnancy
- Database of all needing social services

Trends, problems principles

Not all communities have access to government facilities that provide social services.. In many cases the facilities are dilapidated and not well maintained. Budgetary constraints have negatively affected care facilities for the aged and challenged. Youth have turned to alcohol and drugs, and there has be4en an increase in violence against women and children. Aids is no more a big problem as in past years. ARVs are now freely available, and the number to be taken has been reduced from 3 to 1. Youth unemployment in the district is addressed by the provision of education at the FGET colleges, and in service being provided by the municipalities and sector departments. A database of all services should be updated.

ARTS AND CULTURE

Core issues:

- Proper planning
- Database of performers
- Community awareness programmes
- Initiation schools which are illegal

Trends, problems and causes

Not all towns have arts and culture services close at hand. In almost all the municipalities the museums where they exist are in a poor condition as limited money is available for maintenance and replacement of old equipment. A lack of funds for arts and culture services is a big problem.

The District Municipality is involved in organising cultural events. They can play an important role in coordinating arts and culture and the proper management of resources.

The death of inmates at intiation schools schools is a problem, however the District is involved in ensuring that all schools are compliant with legislation.

TRANSPORT

Core issues

- Public Transport Facilities
- Co-ordination of transport services
- National road traffic through towns
- Integrated Transport Plan
- Rail Transport where it was dicontinued.

Trends, problems and causes

Taxi's fulfill most of the need for public transport within the district. A bus service (Maluti Bus Service) only runs in certain parts of the district, mainly between Bethlehem, Harrismith and Qwa-Qwa. The government's plans with the taxi industry might bring about changes in the transport industry

In many towns taxi ranks do not have sufficient facilities. The taxi ranks are also in many cases not ideally situated. Some of the smaller towns are dependent on traffic passing through on national roads, but this also causes problems such as damaging of streets, spread of diseases and overnighting of large trucks in streets. Public participation and participation of the taxi industry is crucial when transport planning is done.

A comprehensive transport plan should be formulated as prescribed by the National Transport Act for each district municipality.

Good Governance and Community Participation INSTITUTIONAL CAPACITY AND MANAGEMENT

Core issues:

- Training in new laws, policies
- Legal Compliance
- HR development programmes including skills development and competency requirements
- Communication with communities and their participation in municipal issues.
- Inter-municipal relationships, intergovenmental relations and shared services

Trends, problems and causes

A skills development audit has been done and a programme for further development of the skills of municipal workers is being implemented.

Programmes are underway to improve the IT System of all municipalities in the Free State and possibly link all municipalities via the same system. The Provincial Government leads this programme.

Communication between the local and district municipalities are good although it can still improve. High hopes are placed on the IDP process to come up with solutions to many problems. One of the key areas where improvement is needed is the coordination with government departments and service providers.

The district municipality will play an important role to ensure the effective participation of all role players in the planning process.

The view (image) communities have of municipalities are not always positive. A culture of participative governance is slowly being established, but it will take time to establish community participation structures in such a way that it is representative of and informative for communities. Community Development Workers have been employed in all local municipalities, and these have been strengthened by the establishment of ward committees in all wards. The incerntive provided to ward committees assists in this regard.

A delegation system has been approved to avoid blurred roles and resposibilities. The challenge is to find the responsibilities and role that the district municipality can play without duplicating provincial government functions within the local government structure and to build capacity in the district municipality to fulfil this new role. SALGA and other state departments especially the AG, and trasury assist the District in matters of good governance.

In terms of oversight, all municipalities have functional oversight committees. The District provides a shared service for Nketoana and Phumelela local municipalities. The District has already established the Municipal Public Accounts Committee. The District provides shared audit committee services for Phumelela, Nketoana and Setsoto municipalities.

Intergovermental relations are important to the District. The IGR Forum has been establihed, and District based Mayors Forum, Municipal Managers, and IDP and PMS managers forum meet. The District participates in the M&E, IGR, and both MECLOGA and TECHNICAL MECLOGA.

The Peformace Management System Framework has been adopted by Council, and an electronic PMS is to be procured.

CLEAN AUDITS AND IMPROVED REVENUE BASE

Core issues:

Internal capacities of Local and District Municipalities to raise own funding

Operation Clean Audit 2014

Internal control systems

IT related issues

Trends, problems and causes

The revenue base of Thabo Mofutsanyana amounts was approximately R34-36 million per year. The levy system has been abolished, thus the erosion of the revenue base. Levy replacement grant is not enough to cover the District needs. The Municipal

Infrastructure Grant is not allocated to the District anymore.

The District has attained an unqualified audit with matters of emphasis in the past two years. This positive trend has to be replicated to all locals especially Phumelela and

Maluti-a-Phofung.

Internal control system and lack of IT security have been found to be lacking by the

Auditor General.

SECTION C: VISION

VISION

To create integrated, self-reliant and sustainable communities throughout the Thabo Mofutsanyana highlands, with financially viable, participative and

developmental local municipalities.

57

SECTION D: MISSION

MISSION

Continuously improving and developing living conditions of our communities by providing efficient and effective bulk services and create a conducive environment for business opportunities and job creation.

SECTION E: STRATEGIC OJBECTIVES

The development direction that the municipality will follow over the next five years

Introduction

Preparing the IDP is a legal requirement in terms of the Municipal Systems Act (MSA), however that is not the only reason why municipalities must prepare the plans. Under the new constitution, municipalities have been awarded major developmental responsibilities to ensure that the quality of life of its citizens is improved. The new role for local government includes provision of basic services, economic development, promoting democracy and accountability and eradication of poverty. To be able to perform this new role extensive planning is necessary in the form of the IDP.

In order to ensure that the integrated development planning process complies with certain minimum quality standards and that proper coordination between and with spheres of government is established, the preparation of the Process plan is regulated by the Municipal System Act, 2000. The Process Plan will guide the planning, drafting, review and adoption of the IDP. The Process Plan includes the following:

A programme specifying timeframes for the different planning processes

- Appropriate mechanism, procedures and processes for consulting with and participation of local communities, organs of states, traditional authorities and other stakeholders in the IDP process
- The identification of all plans and planning requirements binding on municipalities in terms of the provincial and national legislation.

The process of compiling the Process Plan was done by the Steering Committee and the IDP manager in consultation with the other municipalities under Thabo Mofutsanyana District Municipality.

Institutional arrangements, Role and Responsibilities of Municipal Council

As the ultimate political decision making body of the municipalities, the municipal council has to:

- * Consider and adopt a Process Plan
- * Appoint Steering Committee
- * Consider, adopt and approve the IDP
- * Establish IDP Rep. Forum
- * Provide human and capital resources

The mayoral committee has to:

- Decide on the Process Plan
- Be responsible for the overall management, co-ordination and monitoring of the process and drafting of the IDP, or delegate this function to the Municipal Manager
- Approve nominated person to be in charge of different roles, activities and responsibilities of the process and drafting
- Forms part of the IDP Steering Committee

Municipal Manager/IDP Manager

The Municipal Manager being charged with the function of an IDP Manager has to manage and coordinate the IDP process. This includes to:

- Prepare the Process Plan
- Undertake the overall management and co-ordination of the planning process
- Ensure that all relevant role players are appropriate involved
- Nominate person in charge of different roles and responsibilities
- Ensure the planning process is participatory, strategic and implementation oriented and is aligned with sector planning requirements
- Respond to comments on the draft IDP from the public, horizontal alignment and other spheres of government to the satisfaction of the municipal council
- Ensure proper documentation of the results of the planning of the IDP documents
- Adjust the IDP in accordance with the MEC for Local Government's proposals

Strategic Managers

- Responsible for the implementation of the IDP
- Provide relevant technical, sector and financial information for analysis for determining priority issues
- Contribute technical expertise in the consideration and finalization of strategies and identification of projects
- Provide departmental operational and capital budgetary information
- Be responsible for the preparation of project proposals, the integration of projects and sector programmes
- Be responsible for preparing amendments to the draft IDP for submission to the municipality council for approval and the MEC for Local Government Alignment

 Form part of the IDP Steering Committee and members of the Re. Forum

Consultant/Facilitator

- Providing methodological guidance to the process
- Facilitation of planning workshops
- Documentation of outcomes of planning activities

IDP unit

- Give support in any area within IDP that is needed
- Provide information that will assist in doing the IDP
- Create links between different stakeholders in IDP
- Write terms of reference for the different stakeholders
- Monitor progress with IDP in each municipality
- Management support of implementation of IDP
- Monitor implementation of IDP

Organizational Structures

IDP Steering Committee

Composition:

- Chaired by Mayor
- Secretariat IDP section
- IDP Manager
- Strategic Managers
- Mayoral Committee
- Youth Commissioner
- Internal Auditor

Responsibilities (terms of reference)

- Provides terms of reference for various planning activities
- Commissions research studies
- Considers and comments on inputs from committees/sector departments
- Process, summarizes and document outputs
- Makes content recommendations

• Prepares, facilitates and documents workshop

Representative Forum

Composition:

- Chaired by Mayor
- Steering committee is secretariat
- 15 elected councilors from the district municipality
- 2 representatives of local municipalities (1 councilor, 1 official)
- 2 officials per administration unit of the district municipality
- 1 representative from the different NGOs, trade unions, farmers unions, business association that focus on the regional area
- Professional people when needed

Responsibilities (terms of reference)

- Represent interests of constituencies
- Provide organizational mechanism for discussion, negotiation and decision-making
- Ensure communication between the stakeholders representatives
- Monitor performance of the planning and implementation process

Mechanism and Procedure for Participation

Certain principles with regard to participation of different stakeholders within the IDP process includes the following:

• The elected council is the ultimate decision-making forum on IDPs. The role of participatory democracy is to inform, negotiate and comment on those decisions.

- Public participation has to be institutionalized in order to ensure that all residents of the area have an equal right to participate
- Participation should be structured so that there are clear rules and procedures specifying who is to participate, on behalf of whom, on which issue, through which organizational mechanism, with what effect.

The purpose of participation can be summarized under four major functions:

- 1. Needs orientation: ensuring that people's needs and problems are taken into account
- 2. Appropriateness of solutions: using the knowledge and experience of local residents and communities in order to arrive at appropriate and sustainable problem solutions and measures.
- 3. Community ownership, mobilizing local residents and community partnerships between municipal government and residents for implementation and maintenance.
- 4. Empowerment: Making integrated development planning a public event and a forum for negotiating conflicting interests, finding compromise and common ground, and thereby, creating a basis for increased transparency and accountability of local government towards residents

The Representative Forum will provide the means for participation for the stakeholders that are identified. The representatives will discuss issues pertaining to the Thabo Mofutsanyana District Municipality.

The mechanism for other spheres of government to participate will be the district level events that are mentioned below. The identified government departments, together with the municipalities and the service providers will discuss issues relating to the district as a whole.

Issues, Mechanism and Procedure for alignment

Alignment between the different spheres of government will be regulated by the procedures stipulated in the district framework for IDP. It includes the following:

Role-players

National Government

- Department of Provincial and Local government
- Land affairs
- Department of Water affairs and forestry
- Environment and Tourism
- Department of Trade and Industry
- Social Welfare
- Public works
- Agriculture
- Health

Provincial Government

• Sam departments as National government

Local Municipalities

- Local Municipalities of Thabo Mofutsanya
- Tourism partners (Kwa Zulu Natal, Free State and Mpumalanga)
- All district municipalities in the Free State

Service Providers

- ESKOM
- TELKOM
- Rand Water
- Sedibeng Water
- NGO's, COB's and FBO's
- Educational Institutions
- Union's
- Organized Business
- Others

Communication Mechanism

Communication between different stakeholders is crucial in aligning plans successfully. Appropriate mechanisms for communication will differ from event to event. The PIMS centre will act as the communication link between the various role players and will use Existing communication channels to disperse information. The mechanisms that will be used are:

- Fax and/or e-mail
- Telephones
- Meeting and workshops

Events and Timeframes

The first important event in the IDP review is the Rep. Forum meeting, whereat all role players were briefed about the IDP review process and the development of the Process Plan. The forum has also agreed to meet three times before the end of March 2014.

The first meeting of the Steering Committee was held on the 15 January 2014 whereat the steering committee developed the Process Plan and attached timeframes for the future IDP steering committee meetings.

The steering Committee agreed to meet five times before end of March 2014 to finalize the review process.

Processes followed to Develop the IDP

The dates are as follows:

- 20 January 2014 Adoption of the Process Plan
- 11 February 2014 The Three phases will be consolidated and discussed in one meeting
- 19 February 2014 The steering committee will discuss and develop Performance Management Plan
- 11 March 2014 Linking projects with budget and align Sectoral Plan
- 20 March 2014 Adoption of the IDP review document
- 10 April 2014 Linking project with budget and align Sectoral Plans
- 24 April 2014– Adoption of IDP Review by Steering Committee
- 30 May 2014 Council Adoption

Binding Legislation and Planning Requirement

Constitution of Republic of South Africa 1996

Local government

Municipal System Act, 2000

Municipal Structure Act, 1998

Consumer Affairs (unfair Business Practices) Act, 1996

Local Government Municipal Demarcation Act, 1998

Municipal Electoral Act, 2000

Organised Local Government Act, 1997

Promotion of Local Government Act, 1983

Occupation Health and Safety, 1993

Promotion of Access to information Act, 2000

Promotion of Fair Administrative Justice Act, 2000

Promotion of Equity and Prevention of unfair Discrimination Act, 2000

Appropriation of Revenue Act, 2000

Business Act, 1991

Debt Collectors Act, 1998

Income Tax Act, 1962

Insolvency Act, 1936

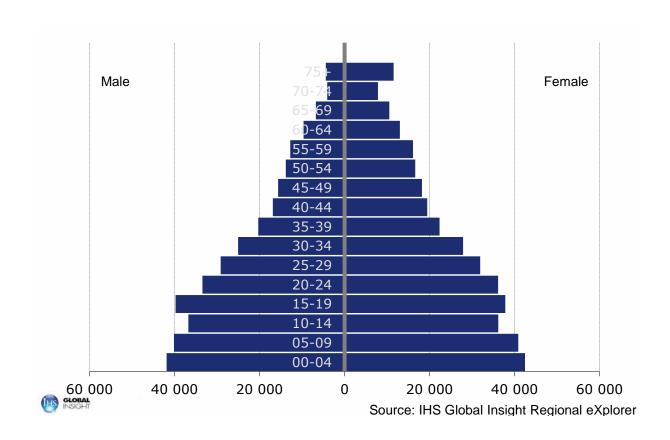
Local Authorities Capital Development Fund Ordinance, 1978 READ WITH Local Government
Amendment Act, 1993
Municipal Finance Management Bill, 2000
Pension benefits for Councilors of Local Authorities Act, 1987
Public Finance Management Act, 1999
Prescribed rates of Interest Act, 1975
Reporting by public Entities Act, 1992
Value Added Tax Act, 1991
Local Government Transition Act, 1993

REPEALED EXECTP FINANCIAL PROVISIONS

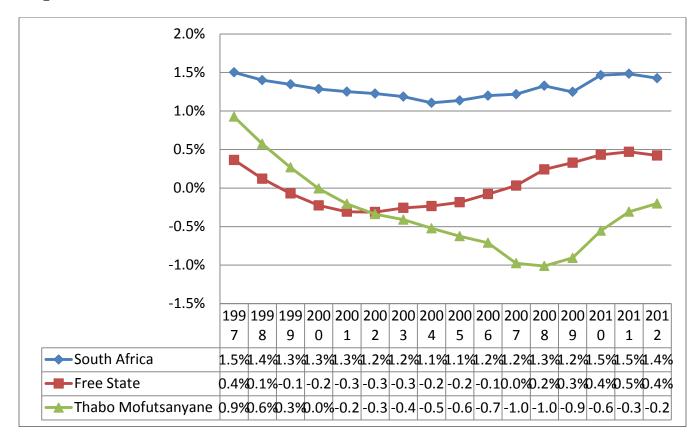
Local Government Property Rates Bill 2000 Electoral Act, 1998 Expropriation Act, 1975 Housing Arrangement Act, 1993

SOCIAL ECONOMIC PROFILE OF THE DISTRICT

Population Pyramid, 2012



Population Growth Rates

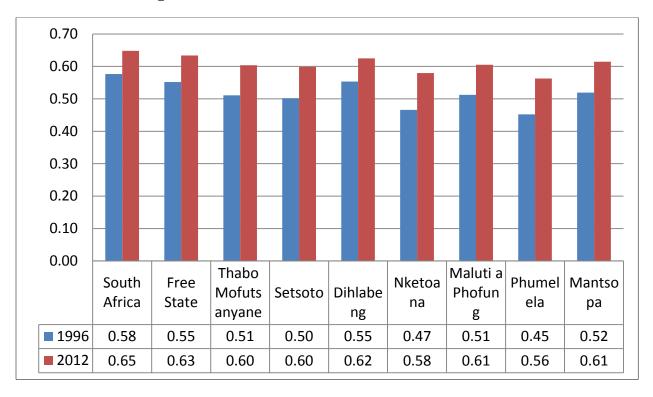


Source: Global insight, Regional eXplorer, 2013

Population Growth Rates

- The FS population growth rate is slower than the national rate, although the gap has been narrowing in the past 10 years.
- Since the year 2000, the population of Thabo Mofutsanyane has been on a decline.
- The population growth rate for Thabo Mofutsanyane has decreased dramatically between 1996 and 2008; from 0.9% to -1.0%.
- However, since 2009 the rate of decline has been on a decrease.

Human Development Index

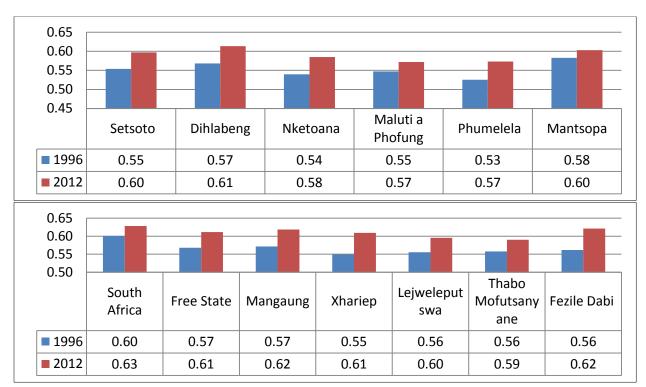


Source: Global insight, Regional eXplorer, 2013

Human Development Index

- The level of development in the country, measured by HDI, has improved significantly from a lowly 0.58 in 1996 to 0.65 in 2012.
- The Free State Province has also improved from 0.55 to 0.63 during the same period, though it remains below the national average
- The region of Thabo Mofutsanyane's HDI increased from 0.51 in 1996 to 0.60 in 2012, lower than the provincial average.
- The municipality with the highest HDI in Thabo Mofutsanyane District is Dihlabeng (0.62), while Phumelela (0.56) has the lowest development level

Gini-coefficient (Inequality)

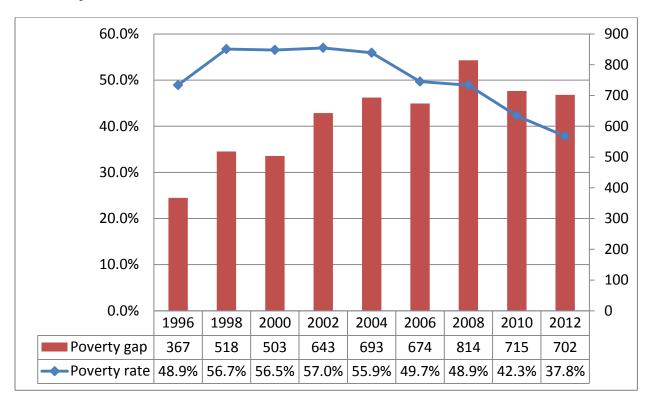


Source: Global insight, Regional eXplorer, 2013

Gini-coefficient (Inequality)

- The level of inequality has increased in the country and in the province compared to 1996.
- Inequality in Thabo Mofutsanyane has also increased; from 0.56 in 1996 to 0.59 in 2012.
- However, Thabo Mofutsanyane has the lowest index when compared to other districts in the Free State.
- There has also been an increase in inequality in all the local municipalities with the Thabo Mofutsanyane District.

Poverty Indicators

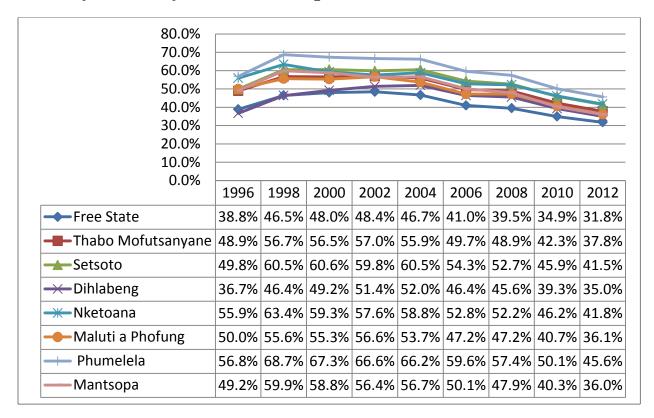


Source: Global insight, Regional eXplorer, 2013

Poverty Indicators

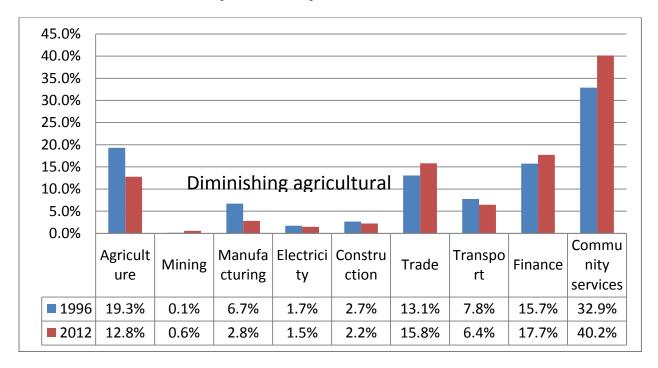
- The percentage of people living in poverty has been on a decline in Thabo Mofutsanyane; from 48.9% in 1996 to 37.8%, representing a decrease of 11.10 percentage points.
- The poverty gap, on the other hand, has however increased from around 367 in 1996 to 702 in 2012

Poverty Rates by Local Municipalities



Source: Global insight, Regional eXplorer, 2013

GDP Contributions by Industry

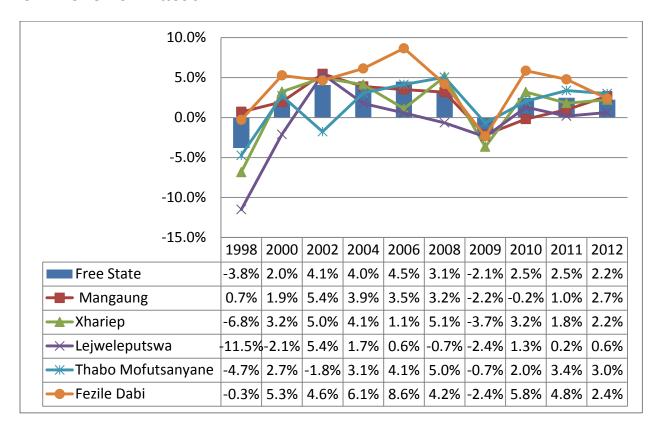


Source: Global insight, Regional eXplorer, 2013

GDP Contributions by Industry

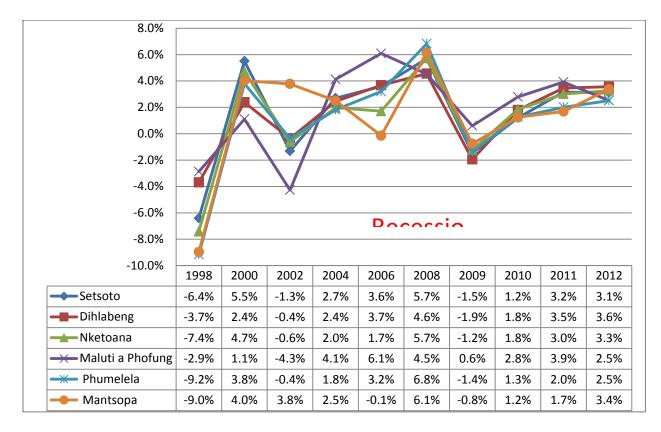
- The biggest sectors in the district in 2012 were:
 - Community services (62.2%)
 - *Finance* (17.7%)
 - Trade (15.8%)
 - *Transport* (6.4%)
 - *Agriculture* (12.8%)
 - The smallest sectors were:
 - Mining (0.6%)
 - *Electricity* (1.5%)
 - Construction (2.2%)
 - Manufacturing(2.8%)

GDP Growth Rates



Source: Global insight, Regional eXplorer, 2013

GDP Growth Rates



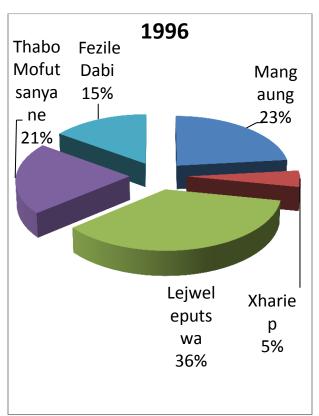
Source: Global insight, Regional eXplorer, 2013

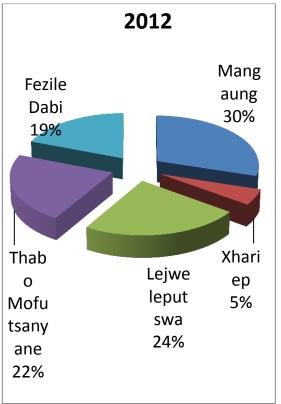
GDP Growth Rates

- Fastest growing municipalities since 1996:
 - Mantsopa (1.7% average)
 - Dihlabeng (1.5% average)
 - Slowest growing:
 - Phumelela (0.7% average)
 - Nketoana (1.2% average)
 - However, in the past 5 years, Maluti a Phofung has been leading the pack with an average growth

of 3.2%, whilst Dihlabeng has been the slowest growing region with 2.2% average growth rate

Employment Share by District





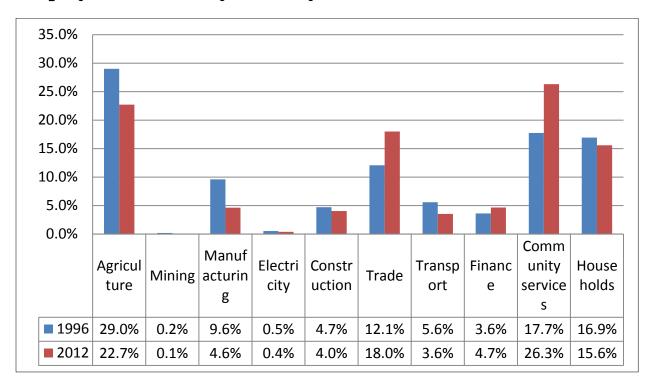
Source: Global insight, Regional eXplorer, 2013

Employment Share by District

- The region of Mangaung is the biggest employer in the province, employing 30% of the people employed in the province; this is in line with its 31% contribution to provincial GDP.
- The biggest regional economy, with a GDP share of around 35% (Fezile Dabi), only employs 19% of the employed in the province, although its share has increased from only 16% in 2002.

• As is the case with the ranking in terms of GDP, Lejweleputswa (24%) and Thabo Mofutsanyane (22%) hold the third and fourth positions respectively in terms of employment share.

Employment Share by industry

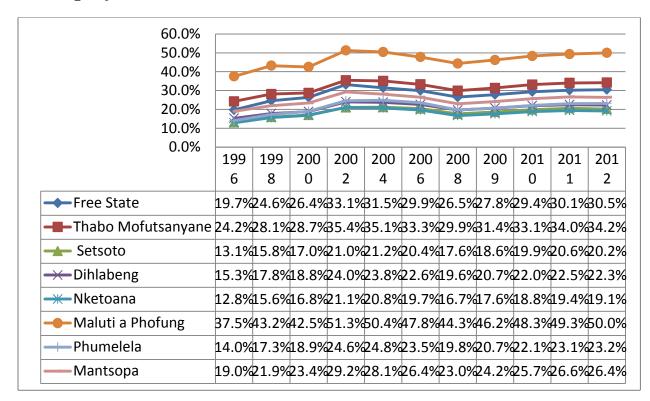


Source: Global insight, Regional eXplorer, 2013

Employment Share by industry

- The biggest employers in the Thabo Mofutsanyane District are the *community services* (26.4%), *agriculture* (22.7%), *trade* (18.0%), and *private households* (15.6%).
- *Mining* is the smallest employer in the region with a share of 0.1%, followed by *electricity* (0.4%).

Unemployment Rates



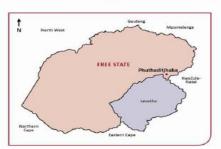
Source: Global insight, Regional eXplorer, 2013

Unemployment Rates

- The Free State province had the highest unemployment rate in the country at 30.5% in 2012.
- The Thabo Mofutsanyane unemployment rate was above the provincial average at 34.2% in 2012.
- Since 1996, the unemployment rate in Thabo Mofutsanyane has been consistently above the provincial rate.
- Maluti a Phofung has the worst unemployment rate within the Thabo Mofutsanyane District at 50.0%.
- The rest of the local municipalities have unemployment rates that are below the district and provincial unemployment rates

PHUTADITJHABA

District Municipality: Thabo Mofutsanyana | Local Municipality: Maluti-a-Phofung



Phutaditjhaba, formerly known as Witsieshoek, is located in the mountainous area of the former homeland of Qwa-Qwa in North-Eastern Free State.

Population in 2011: 80 565 (3.5% of the Free State population)

Enterprise dependency: 208.2 persons per enterprise.

Enterprises in 2008/09: 387.

Special entrepreneurial enterprises 4.4% Run of the mill 95.6%.

Agricultural products and services 0% - Tourism & hospitality enterprises 3.1% -

Traders 29.5% - Health services 8.5%.

Business sectors lacking in Phuthaditjaba: 3.

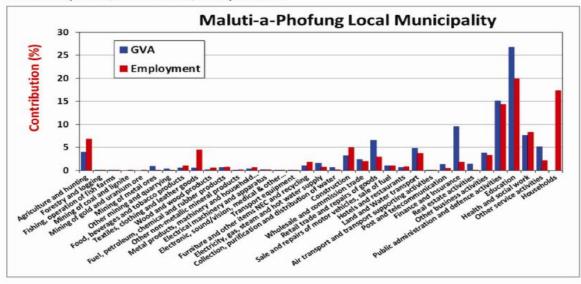
Phutadtjhaba has a reasonably balanced enterprise architecture dominated by the trade sector.

Towns with similar enterprise structures: Harrismith, Bethlehem, Ficksburg, Ladybrand, Parys, Welkom, Hertzogville, Jagersfontein, Phuthaditjhaba, Botshabelo, Lindley, Hennenman, Kestell, Koffiefontein. The enterprise architectures of this group, mostly but not always large towns, are well balanced and not very dependent on the agricultural sector.

Social Issues

Maluti-a-Phofung LM: Gini coefficient: 0.60, Human Development Index: 0.49

Where is money earned (Gross Value Added) and are jobs created?



The education sector adds the most economic value (27%) in this municipality followed by the public administration (15%) and the financial services (10%) sectors. The trade sector (wholesale and retail) adds about 10%.

Jobs are created mainly in the education (20%), household (17%) and public administration (15%) sectors. The health and social work and agriculture sectors add about 7-8% each of jobs and construction, transport and textile manufacturing about 5% each.

Maluti-a-Phofung municipality is located in the North Eastern Free State. Mining plays no role in economic value addition and job creation. Education, public administration and financial services add the most value to the local economy. There is a heavy dependence on public money (for education and public administration) and households for job creation (about 42%). A range of other sectors provide lower levels of jobs. Agriculture is not particularly important in adding economic value but does provide about 7% of employment. Textile manufacturing and trade are important in job creation. The vulnerability of the textile sector where factories in Phuthaditjaba compete with mass production rather than with differentiated products, is a major threat. As a former homeland town the economy of Phutaditjhaba still appears to be skewed towards a dependence on public money.

STATUS QUO ASSESSMENT

Water

District Water Sector Forum

Thabo Mofutsanyana is not a water services authority at the moment but we are still striving to be one. We are currently participating In the water sector forum which is comprised of representatives from the following departments:

- Water Affairs
- Cooperative Governance
- > Traditional Affairs
- > Health
- > Education,
- > SALGA
- Representatives from local municipality in the District,
- ➤ Water boards operational in the district and other relevant stakeholders whose operations or mandate have impact or impacted upon by the business.

Waste

In our district we have established the Thabo Mofustanyana Waste and Air Quality management forum. This has been acquired through the assistance of Environmental Health Officer from the department of environmental Affairs.

Goal stoves



Biomass burning





Aerial pesticide spraying

Environmental Management

C	COMMUNITY SERVICES			
	KEY PERFOMANCE	DETAILED ACTIVITIES/ PROGRESS		
	AREAS			
1	Environment Planning & Management	A. Atmospheric Emission License (AEL) B. REDISA Waste Plan C. Free State Air Quality Emission Inventory D. Environmental Impact Assessment (EIA)		

	KEY PERFOMANCE	DETAILED ACTIVITIES/ PROGRESS
	AREAS	
2	Facilitate and coordinate environmental capacity building initiatives	Environmental Calendar Days Awareness Basic Environmental Management Course
3		District Environmental Forum
	Facilitate and support environmental governance processes and forums/structures	Provincial Environmental Forum
4	Support the implementation of	1. Youth Jobs in Waste
	Environment EPWP projects for DEA-	2. Youth Environmental Service (YES)
	Social	3. Upgrading Seekoie-Vlei Nature Reserve Project
	Responsibility Program and municipalities	4. Sterkfontein Nature Reserve Project

At the District we are currently relying on the EHP as a warmbody executing issues of air quality management. We are also participation in the free state Greenhouse Gas emission inventory waste management. We also enjoy support from DEA. All our EHPs have undergone a training offered by CUT training institution and still awaiting grading by the Province.

- We have an integrated waste Management Plan.
- Environmental Waste Impact Assessment
- We are busy with the following:

- Decomposing of mahen motors service station
- Merapi Photovoltaic Solar energy
- Basutu Fuels

INVENTORY FOR BOILERS/ SCHEDULED PROCESSES/ LISTED ACTIVITIES

			1	
				OPERATING OR NOT
FICKSBURG HIGH SCHOOL	c/o McCABE & LANG STREET,			
HOSTEL (House Van der Walt)	FICKSBURG, 9730	051 933 2264	B. VAN ZYL	BOILER NOT IN USE
	c/o KLOOF & KORT STREET,			DOLLED IN
KING'S SCHOOL	FICKSBURG, 9730	051 933 2731	C. HARVEY	BOILER IN USE
HENRY FOODS FACTORY	VAN SOELEN STREET, FICKSBURG, 9730	824457943	F SCHOONHOVEN	BUSINESS CLOSED BOILER NOT IN USE
L				
	37 VOORTREKKER STREET,			
HIGHLANDS HOTEL	FICKSBURG, 9730	051 933 2214	N. VIKEREY	BOILER IN USE

FICKSBURG PRIMARY SCHOOL HOSTEL (Huis Fouche)	7 HILL STREET, FICKSBURG, 9730	051 933 2261	MR VENTER	BOILER NOT IN USE
PHUTHOLHOA HOSPITAL	VAN DER MERWE STREET, FICKSBURG, 9730	051 933 2284	I. DU TOIT	INCINERATOR NOT IN USE
JOHN NEWBERRY HOSPITAL	CLOCOLAN	051 943 0434	O. KOPANE	INCINERATOR NOT IN USE
CLOCOLAN PRIMARY	CLOETE STR 5 CLOCOLAN	519430403	F BRANDT	BOILER NOT IN USE
SETSOTO MUNICIPALITY	INDUSTRIAL ROAD FXB	051 933 9300	S RAMAKARANE	BOILER NOT IN USE(FXB ABATTOIR)

Name of company	Address
Clover SA	2 High Street
Ciglers Butchery	18 High Street

Protea Chemicals	Robertson Street(INCOMPLETE
Mac O Meats	Archbell Street(incomplete
Provincial Hospital	Hospital Street
MEDICLINIC	DE LEEUW STREET
PHEKOLONG HOSPITAL	RIEMLAND ROAD
VOORTREKKER HIGH SCHOOL	WEST STREET
MALUTI SCHOOL	CHURCH STREET
TRUIDA KESTELL PRIMARY SCHOOL	WESSEL STREET
WITTEBERG HIGH SCHOOL	PLEIN STREET
AFGRI CO- OP (HEAT BLOWERS)	PRETORIUS STREET
WG WEARNE, (CRUSHERS)	FOURIESBURG RD
	CAMBRIDGE STREET

ASPHALT PLANT	
OMNIA FERTILIZERS	

Roads

The National Land Transport Act (NLTA) of 2000 establishes guidelines for the development of an Integrated Land Transport Plan which should form part of the integrated planning processes of the municipality, specifies a number of statutory plans that should guide land transport planning. The core purpose of ITP preparation processes is to comprehensively and strategically address all aspects of the transport system in a planning area in terms of status quo situation as well as to formulate a framework for a sustainable development of the transport system alinged with other developments component. The Integrated Transport Plan was prepared for the five-year period 2005 and 2010, it was envisaged that the plan will considerably be updated yearly.

The roads projects were executed through labour intensive methods, as it has created jobs and other developmental opportunities. Through these roads projects the following basic needs of the communities has improved.

- Better transport facilities as a result of better access roads
- Safety of road users, pedestrains and the general public

- Improvement in the standard of living through job creation for the local people
- Maximization of local resources e.g. labour and material usage
- Economic empowerment through training of local people.

EPWP Implementation

Most of the projects were implemented through the EPWP on the projects. The design and implementation of the projects was done in terms of the guidelines and policies of the new Expanded Public Works Programmes (EPWP). The EPWP policy was endorsed and approved by council in December in 2012 and must be rewieved annually. The council approves that EPWP and IDP's must aligned to ensure is mainstreamed within the institution.

Governance Structures

Council Committees

Internal Audit function

Audit committee

We have an audit unit that is fully staffed and functional.

• Oversight Committee

We have an MPAC committee (section 79 committee) established in terms of section 79 of the Municipal Structures Act. This committee plays an oversight role in Thabo Mofutsanyana. This is a work plan in place serving as a guide for this committee.

Ward committee

Ward committees have been established working hand in hand with our local municipalities. They have also enjoyed induction spearheaded by the CoGTA and District office of the Speaker. At the moment they relish out of pocket incentive or stipend. This is monitored by both district and CoGTA.

Supply Chain committees

We have all committees that are well functional.

- ➤ Bid Specification Committee
- ➤ Bid Evaluation Committee
- ➤ Bid Adjudication Committee

Institutional Development and Transformation

ITEM	Availability	Status
Information Technology	Partly Available	In progress
Availability of skilled	Partly Available	Needs assessment
staff		
Organizational	Available	To be Reviewed
Structure		
Vacancy Rate	Critical Post Advertised	To be filled
Skills Development	Available	Approved
Plan		
Human Resource	HR Policy Available	To be Reviewed
Management Strategy		
or Plan		
Individual Performance	In Progress	Implementation in
and organismal and		2014/15
systems		
Management ,	In Progress	Implementation in
Evaluation and		2014/15
Reporting Processes		

and Systems	
and bysicins	

Financial Viability

Supply Chain Management Policy - Staffing

We have supply chain management policy in place and it has been approved by council. Supply chain personnel align themselves with what is enshrined in the policy. We have advertised the Supply chain manager position and closing date has passed. Due processes will follow in due course.

Staffing of the finance and Supply Chain Management Units

Payment of creditors - creditors are paid within 30 days

Attach the report of Auditor General Findings and Financial Management systems

Local Economic Development

Local Economic Development Strategy

We have the LED strategy and at the present juncture the strategy is under review by the DTI. To date the progress made is that they have already completed the following Phases which for the integral parts of the review.

- 1. Situational Analysis which include the Socio Economic Analysis
- 2. Opportunity Analysis (Where all sectors that have a competitive advantage in the District are analysed)
- 3. They are currently working on the strategic alignment and institutional arrangements session

The Outstanding sections are:

- a) Policy alignment
- b) Projects identification
- c) Implementation

PHUTADITJHABA

District Municipality: Thabo Mofutsanyana | Local Municipality: Maluti-a-Phofung



Phutaditjhaba, formerly known as Witsieshoek, is located in the mountainous area of the former homeland of Qwa-Qwa in North-Eastern Free State.

Population in 2011: 80 565 (3.5% of the Free State population)

Enterprise dependency: 208.2 persons per enterprise. Enterprises in 2008/09: 387.

Special entrepreneurial enterprises 4.4% Run of the mill 95.6%.

Agricultural products and services 0% - Tourism & hospitality enterprises 3.1% -

Traders 29.5% - Health services 8.5%.

Business sectors lacking in Phuthaditjaba: 3.

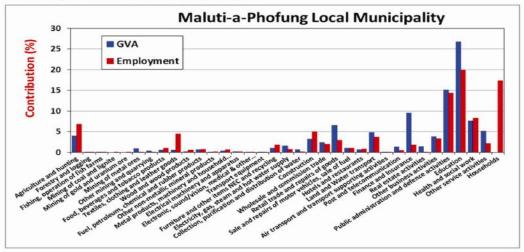
Phutadtjhaba has a reasonably balanced enterprise architecture dominated by the trade sector.

Towns with similar enterprise structures: Harrismith, Bethlehem, Ficksburg, Ladybrand, Parys, Welkom, Hertzogville, Jagersfontein, Phuthaditjhaba, Botshabelo, Lindley, Hennenman, Kestell, Koffiefontein. The enterprise architectures of this group, mostly but not always large towns, are well balanced and not very dependent on the agricultural sector.

Social Issues

Maluti-a-Phofung LM: Gini coefficient: 0.60, Human Development Index: 0.49

Where is money earned (Gross Value Added) and are jobs created?



The education sector adds the most economic value (27%) in this municipality followed by the public administration (15%) and the financial services (10%) sectors. The trade sector (wholesale and retail) adds about 10%.

Jobs are created mainly in the education (20%), household (17%) and public administration (15%) sectors. The health and social work and agriculture sectors add about 7-8% each of jobs and construction, transport and textile manufacturing about 5% each.

Maluti-a-Phofung municipality is located in the North Eastern Free State. Mining plays no role in economic value addition and job creation. Education, public administration and financial services add the most value to the local economy. There is a heavy dependence on public money (for education and public administration) and households for job creation (about 42%). A range of other sectors provide lower levels of jobs. Agriculture is not particularly important in adding economic value but does provide about 7% of employment. Textile manufacturing and trade are important in job creation. The vulnerability of the textile sector where factories in Phuthaditjaba compete with mass production rather than with differentiated products, is a major threat. As a former homeland town the economy of Phutaditjaba still appears to be skewed towards a dependence on public money.

Job Creation initiatives by Municipality

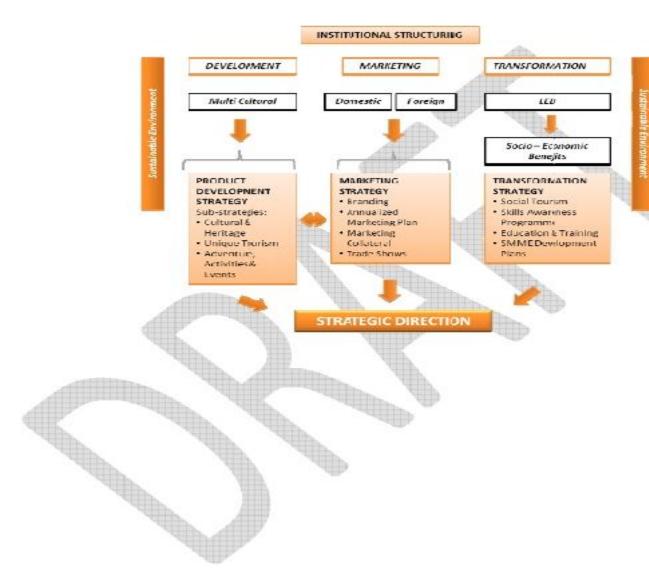
Thabo Mofutsanyana has signed a grant agreement with IDC to the tune of R800 000. As a working capital to cater for women co-operatives within its ambit. We are also working hand in clove with the DTI to also access various grants available for our smme's and municipality itself e.g Infrastructure grant e.t.c. We relished the support of the DTI in our IDP representative forum where all resources necessary and available to be exhausted by the municipality to create jobs and sustain projects were unpacked. Internal processes are currently ensuing for our second session with the DTI.DETEA is also deploying its support to us and currently with regard to development of exit strategy which is an augment to cementing of sustainability. We have also signed a memorandum of understating with Seta to ensure that our community as patrons of development are fed with various skills. This will enable them to create jobs on their own subsequently their own bosses not job hunters. During procurement of services by our supply chain we consider our consider our emerging smme's as our first priority. To hint one our EPWP overalls are procured strictly from our own incubated cooperative. This trend will be cascaded to other categories of cooperatives depending on our need as the district. We are currently busy with the drafting of local procurement policy. We have a EPWP Policy in place. We envisage to execute at least one project from each unit of Thabo Mofutsanyana thus community services, rural and land reform and LED in a labour intensive and cbp way . This exclude what we have to execute through our EPWP.

Our smme's specifically those operating from FDC factories doing sawing ,are not maturing and flourishing because there is middle man who buy their brands and take them into SABS approved standard. After that sell them to stores like PEP stores . We sought assistance from seda as our intervener to break the brick wall they are facing. Due processes are in progress. We also are busy attempting to extend their market taking samples to various institutions e.g. Hopices , Hospitals Childcare centers , Government subsidized Schools. The aims is to strive for their sustainability even though they still thrive.

LED Forums

We also have LED forum established in some municipalities within the ambit of Thabo Mofutsanyana. Currently they are not functional. A panacea to that plight is that we are going reestablish the forum. That process will firstly be rolled out at local municipalities. The District LED forum will be comprised of two members nominated from LED forum of each local municipality.

Tourism as part of improving municipality economic viability



National Department of tourism planning to revive Qwa Qwa Quest house and thabo mofutsanyana tourism unit is also part of the planning team. We are in the process of understanding of signing the memorandum of understanding as this project is going to improve our economy and create jobs for our cohorts. We are also going to establish the so called visitor information center in Clarens. This will

done in collaboration with our local municipality called. Through our joint planning with DETEA with have made a tremendous progress on this project thus:

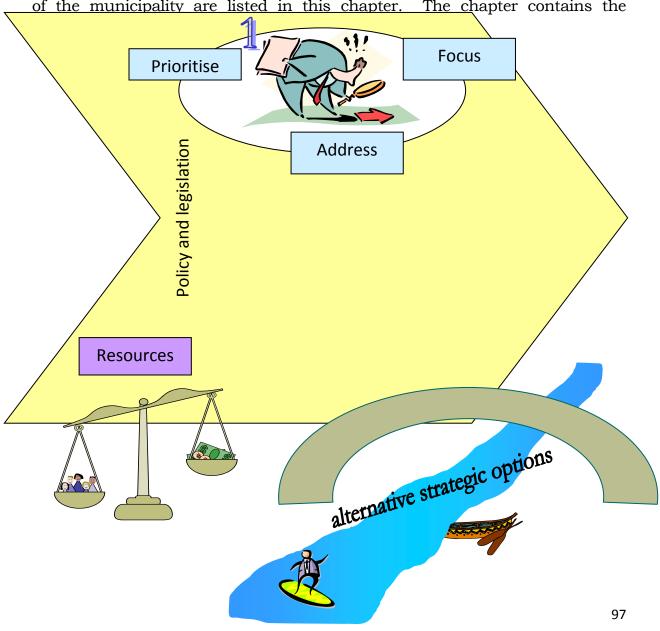
- a) We have already identified a site
- b) Plans approved
- c) Mock-up business plan and costing

We are also going to roll out the project called dinosaur interpretation center with SANParks: which emerged after an egg of a dinosaur was found on golden gate. This is a community beneficiation project and it will definitely have a positive impact on the growth of our economy as it will attract more tourists. This is going to be the structure of its own kind because its geographical position will be underground. This also mean more jobs for our communities which is alignment to the National Development Plan: Creating more jobs: Vision 2030. We are participating in various tourism forums established for the betterment and uplifting of tourism in Thabo Mofutsanyana.

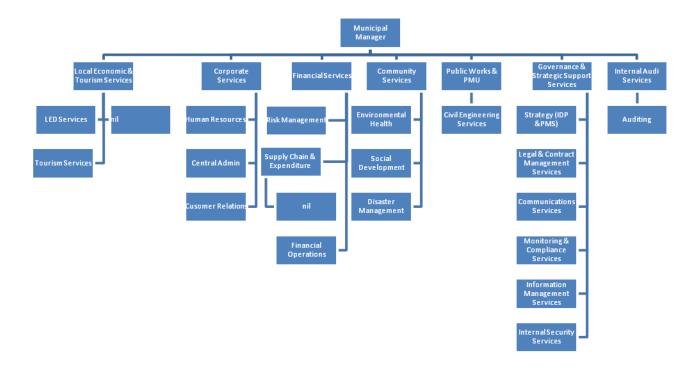
Objectives

Introduction

This is the most important chapter as it contains the vision and development objectives of the municipality. In other words what the municipality want to achieve over the next five years. It also contains the how part. The strategies of the municipality are listed in this chapter. The chapter contains the



Sector Plans Appended as Annexures SECTOR INTEGRATION PROCESS Step 1 Step 3 Step 4 Step 5 Strategy Support plans Developmenta Social, Economic & Implementation **Spatial Vision** Input Sector Plans Environmental vision **I Outcomes** Spatial Development Framework (SDF) Disaster Integrated Management Plan Integrated Waste Financial Cities, towns, Management Plan Plan/Strategy rural areas & Integrated Human Settlement Plan social Cohesion Integrated Transport Plan Local Economic Integrated Energy Development **Local Economic** Plan Integrated **Development Plan** Comprehensive Infrastructure Plan **Water Services** Institutional Plan Development plan Environmental **Management Plan** Environmental Sustainability



Objectives and Strategies

Objectives are phrased for each priority issue in a way which describes the envisaged situation related to the priority issue within a five-year period. The objectives inform/guide the strategies. Strategies can be defined as the ways (how) to achieve objectives. Projects are a temporary set of measures/interventions that translate the strategy into practice. Objectives related to infrastructure will be problematic to achieve due to the District not having any MIG allocation for the present MTF.

IDP Objectives and Strategies

IDP OBJECTIVES AND STRATEGIES

Priority Issue	Objective	Outcomes	Strategy
Water	To ensure that adequate water is available in order that all rural and urban communities have access to potable water, which is provided on at least RDP standards and at affordable rates.	Increase the percentage of access to potable water on at least RDP standards	Build capacity at the district municipality to fulfill its role as a bulk services provider Assist local municipalities to provide an effective and affordable service to their community (urban and rural) Apply to funding agencies for funds and grants.
Sanitation	To provide an acceptable and affordable sanitation system for the entire region (VIP or waterborne)	Healthy living conditions for all; Increase access to basic sanitation	To ensure that the sanitation infrastructure of the entire region has sufficient capacity and functions properly. Apply to funding agencies for funds and grants.
Electricity	To have a reliable electricity distribution system throughout the region for both rural and urban areas.	Equal access to electricity by all	Lead municipalities to adopt a uniform approach to deal with electricity through the energy forum Encourage municipalities to make use of different sources of energy that is cost effective and environmentally friendly Encourage service providers to get involved in the integrated planning of the district

Priority Issue	Objective	Outcomes	Strategy
			Encourage local municipalities to address the needs of farming communities, especially farm workers, farmers, and provide funding thereof
Waste Manageme nt	To ensure that waste management services at all local municipalities meet the legal and environmental requirements and are managed to appropriate standards	All legal requirements in terms of waste management are met.	Advise local municipalities on appropriate measures to control health risks at solid waste dumping sites. Assist local municipalities to control health and environmental risks in the management of solid waste
Roads, Streets, Stormwate r	To provide overall planning and provision of streets and stormwater systems for all municipalities within	Well maintained and safe roads throughout the district	See to it that a proper stormwater, and roads plan for all towns and townships are developed. Provide paving and tar in major streets.
	the region in phases over the next 5 years.		Build the capacity of the district municipality in infrastructure development.
			Use community based public works programme methods for procurement, planning, construction and maintenance
	To have an effective national, primary and secondary road system that is well	Safe and maitained road networks	Share resources of provincial department - money, equipment
	maintained.		Facilitate the establishment of public private partnerships to maintain roads

Priority Issue	Objective	Outcomes	Strategy
			Apply for funding from different sources
			(National, Provincial – grants, MIG,
			District Municipality/ Farmers, License
			fees/Local municipalities)
			Establish a forum for the 4 spheres of government for planning of roads and Stormwater and sorting out responsibilities
			Maintain priority roads
			The construction and upgrading of
			roads should take into consideration
			the cost of maintenance – paving of
			roads
Housing	Co-ordinate and	All people	Develop a database on housing and
	facilitate all housing	have access	update it continuously
	requirements and	to safe formal	
	funding allocations properly	housing	
	property		Apply for accreditation from the
			Department of Housing
			Establish a of Housing Forum at District level
			Assist local municipalities to establish housing support centers within communities
			Assist to speed up the process of securing land tenure and addressing the land restitution problem.

Priority Issue	Objective	Outcomes	Strategy
Cemeterie	Cemeteries in all	Sufficient and	Facilitate and advise local
s	municipalities are	suitable land	municipalities on the provision and
	adequate for future	have been	maintenance of cemeteries through the
	needs and are well	provided for	Spatial Development Framework
	maintained	cemeteries	
Rural	Land is developed on	Effective and	Ensure that the principles of the DFA
Developm	the basis of	sustainable	are adhered to when planning
ent	integrated planning and participation by	development and use of land	decisions are taken
	all relevant role		Ensure proper communication between
	players		community, national and provincial
			departments and the municipality
			Ensure that all areas and communities
			are represented in planning activities
Telecomm	Improve access to	Enhanced	Facilitate the provision of community
unication	communication	communicatio	telecommunication infrastructure and
		n	upgrade infrastructure where
			necessary.
Municipal	To provide a	Comprehensiv	To ensure microbiological and
Health	comprehensive	e Municipal	chemical food security in the informal
Services	Municipal Health and	Health and	and formal sector.
including	Environmental	Environmental	To ensure that drinking water as well
Environme	Management Service	management	as water for used for recreational
ntal	to the community of	services	purposes are safe with special
Manageme nt and care	TMDM.	rendered to	emphasis on rural and under-serviced
in and care		the community of TMDM.	areas
			To ensure atmospheric safety by
			minimizing exposure of the community
			to harmful radiation, air and noise
			pollution

Priority Issue	Objective	Outcomes	Strategy
			To promote improvement of sheltering
			(housing) to improve living conditions
			regarding ventilation etc.
			To ensure biological security with
			regard to vector control, poisonous
			vegetation and infectious diseases
			To facilitate the improvement of
			sanitation conditions in the community
			To prevent unintentional intoxication or
			pollution of soil, water and food
			resources by pesticides, household
			and any other chemicals
			To ensure that one Environmental
			Health Practitioner is available per
			15 000 of the population of Thabo
			Mofutsanyana District Municipality
Education		l	
and			
training	Improve the level of	Communities	Facilitate the use of SETAs in all areas
	education and skills	are able to	
	of the community	compete in the	
		global market	
			Improve the level of service of existing
			FETs, learning institutions and schools
			Create public awareness on adult basic
			education programmes

Priority Issue	Objective	Outcomes	Strategy
-	Schools achieve high		Facilitate the establishment of a district
	pass rates in all		level forum consisting of local
	grades throughout the		government, the Department of
	district		Education and school bodies that can
			look at all education issues
			Establish the District Bursary fund for
			the needy children that perform well in the school
			Encourage the implementation of a
			skills development strategy with all
			SETAs, FET, and the University
Environme	Thabo Mofutsanyana	Clean and	Reduce the use of wood and coal as
ntal	district area has a	healthy	an energy source and encourage
Manageme nt and	clean and healthy environment	environment	people to make use of alternative sources of energy
Care			Promote the implementation of
			alternative sanitation systems that are
			cost effective, use less water, are not
			detrimental to the environment
			Encourage ecologically viable commonages.
			Encourage municipalities to ensure
			that all communities are educated in
			terms of the prevention of all forms of
			pollution and preservation of natural
			resources.
Safety and	Thabo Mofutsanyana	Investor	Encourage local municipalities to
Security	is crime free area	friendly area	participate in drawing safety plans
		-	

Priority Issue	Objective	Outcomes	Strategy
	The SAPS is involved		Encourage the involvement of the
	in all municipal planning activities		SAPS in municipal planning activities.
	Improve the relationship between farmers and farm workers		Make people aware through Farmers unions, public meetings, mass media to be tolerate— educate farmers and farm workers on better human relations
	Reduce the number women and children abused and raped.	Safe communities	Mobilise communities and resources to fight against women and child abuse and rape
	Improve traffic policing and safety conditions on all roads	Safe Roads	Organize Road Safety Awareness Programmes
			Coordinate planning for emergency services
Transport	A properly coordinated public transport system exist in the district	Public transport are accessible and properly coordinated	Engage with the provincial department to clarify roles and responsibilities with regard to public transport
			Develop a Integrated Transport Plan for the district
			Regulation of taxi industry
			Proper taxi ranks are provided in all areas
Sports and	Proper sport and recreation facilities	Improved quality of life;	Improve existing sports facilities

Priority Issue	Objective	Outcomes	Strategy
Recreation	are available to all communities	Culture of sportsmanship	Provide a variety of sport and recreation facilities for staff and communities
			Encourage private institutions to organize sports and recreation events in Thabo Mofutsanyana
Disaster Manageme nt	Proper contingency plans for disasters at local municipal level	Disasters have a minimum	Coordinate disaster management planning
	as well as at district impact on	impact on the community	Make provision for disasters within the municipal budget
			Ensure training of communities in terms of assistance during disaster
			Create awareness of the dangers of firefighting and other disasters and procure firefighting equipment.
			Capacitate the municipalities to cope with fire fighting
			Create a culture of pride about our veldt and grass.
Rural Developm ent	All adult residents should have access to ownership of land.	The number of informal settlements decrease	Assist in speeding up the land claim processes
		Security of tenure for all	Facilitate the process of transferring state owned land to relevant communities/authorities.
			Inform communities on different programmes of the Department of Rural Development

Priority Issue	Objective	Outcomes	Strategy
	Farm workers have		Engagement of farmer's union and
	security of tenure		farm workers to comply with relevant legislation
			legislation
			Facilitate a process whereby farm
			workers have access to housing, electricity and land ownership.
			electricity and land ownership.
Agricultural	Stimulate the	Enhance	Encourage local municipalities to make
Developm	agricultural	economic	municipal land available at affordable
ent	development of the region through the	growth; Sustainable	rates for small-scale and emerging farmers.
	production of unique	livelihoods;	lamers.
	and value adding	Decrease	Identify groups, and co-operatives for
	products and to	unemployment	agriculture projects
	ensure the		Establish private public partnership for
	development of small- scale and emerging		marketing of produce
	farmers.		Encourage establishment of value-
			adding business, industries
			Promote permaculture and organic
			production to produce unique products
			for the area
			Co-ordinate meetings between
			agriculture extension officers, emerging
			farmers and commercial farmers to
			share knowledge and experience and to build ties
			Facilitate resolve of conflicts between
			emerging and commercial farmers and/or beneficiaries of projects.
	A significant number of small-scale and		Co-ordinate training of emerging
	emerging farmers (of		farmers by the Department of Agriculture
	omorging familion (of		, ignoditato

Priority Issue	Objective	Outcomes	Strategy
	which at least 30%		Assist farm workers to have access to
	must be women and 5% disabled people)		training from the department
	received training and		Facilitate establishment of mentorship
	have become		programmes for emerging farmers
	effective commercial farmers.		Coordinate the monitoring and facilitating of agriculture projects and make sure that assistance is rendered with the sustainable of the projects with the help of the provincial department.
	Sustainable community gardens exist throughout Thabo Mofutsanyana		Encourage the establishment and maintenance of community gardens
Tourism	Tourist attractions	Enhance	Identify a set of standards for tourist
Developm	and facilities meet	economic growth; Sustainable livelihoods; Decrease unemployment	attractions and facilities and monitor it
ent	standards tourism is promoted on a regional level.		Capacitate the department of tourism in TMDM to enforce the standards and policies set by the tourism body
	Tourist routes are established		Establish tourist attraction routes
	Ensure the effective marketing of the region for tourism supported by all roleplayers.		Create and awareness (culture) for tourism in the region with local people
			Make maximum use of technology to market the area
			Focus on the areas cultural heritage when marketing the area
			Develop a comprehensive marketing strategy through the tourism body

Priority Issue	Objective	Outcomes	Strategy
			Encourage local municipalities to establish tourism offices
			Strengthen tourism networks with other regions
	Ensure the strengthening and		The district should account to all
further growth of current festivals in region	current festivals in the		The district should support local festivals by attending festivals and making use of them to market the area
	Strengthen the efforts of previously disadvantaged people in tourism		Sell products produced locally by disadvantaged people at various shows and exhibitions around the country
development by creating opportunities for them especially within cultural tourism.		Train people in producing good quality arts and crafts and in business skills so that they will be able to market their products	
			See strategy 3.1
Industrial Developm ent	To broaden the industrial base/capacity of the	economic	Coordinate industrial development efforts of local municipalities
	district		Distribute information on training courses available and financial institutions that can fund upcoming industries
			Investigate the possibility of developing a regional cargo airport
			Improve access to entrepreneurship training facilities by 10%

Priority Issue	Objective	Outcomes	Strategy	
Corporate	Maintain the	Integration of	Create a corporate culture, identity and	
Governanc	institutional capacity	all	vision	
e, Good	to implement the IDP	departments		
Governace	and accompanying	and spheres	Streamline the organogram in terms of	
, and	programmes	of	the IDP	
Communit	effectively and	government;	Place and appoint paragonal	
у	efficiently	Coherent and	Place and appoint personnel	
Participatio		cooperative	Develop an employment policy for	
n .		public service	employment equity, placement policy,	
			basic conditions of employment and	
			skills development plan.	
			·	
	Create a responsive and accountable	Team work	Build team spirit	
	and accountable	Knowledgeabl	Orientate staff on all legislation	
	auministration	e staff	governing the activities of the district	
		The IDP to	Make the IDP a working document for	
		guide all	all staff	
		planning		
		Clean Audit	Engender strict financial discipline to	
		reports, or	root out corruption practices that may	
		opinions	occur in the absence of discipline	
		Measurable	Install a PMS tool for the entire District	
		KPIs are		
		attained		
		Transparent	Encourage and Promote Community	
		Goverment	involvemen through ward	
			committees,and CDWs	
Financial	Effectively manage	Increased	To increase the revenue base of the	
Vioability	the finances of the	income	District by meeting all creteria for grant	
	District and		funding.	

Priority Issue	Objective	Outcomes	Strategy
	development		To supplement the existing revenue
	necessary measures		base of the District Council by
	for full accountability		exploiting new potential source of
	and reportimng.		income.
		To meet the requirements of clean audit	To ensure that the District Council in conjunction with all municipalities applies an effective debt collection, income collection, and effective reporting systems.
Safe IT Environme nt	Safe IT systems are in place	Foolproof IT systems, and good polcies	To install own protected servers, and develop policies

DEVELOPMENTAL STRATEGIES

The policy framework for the development objectives and strategies

Introduction

Strategy decisions of a municipality have to be informed by two sides: Firstly by the local context, i.e. by the municipality's priority issues, it's vision and objectives, and secondly by national and provincial policy and strategy guidelines.

During a district level workshop where the municipalities within Thabo Mofutsanyana participated together with key government departments and service providers these national and provincial policy and guidelines were scrutinized together with the local priority issues. The result of this was guidelines that will be able to inform local decisions on strategies. These guidelines are an important integration tool within the IDP process. It leads the municipalities of Thabo Mofutsanyana and government departments to move in the same direction and by doing so optimizing the use of resources and limiting the possibility of duplication.

Although these guidelines are not legally binding, by not taking them into account when deciding on strategies, you run the risk of not qualifying for funding for further projects should these be in contrast to the guidelines.

There are five crosscutting issues for which strategic guidelines have been formulated. Under each of these issues the national and provincial policy and legislation to be considered have been listed. Following that is the localised strategic guidelines for the specific issues. These two categories should be read and used in conjunction with each other. No national or provincial policy can be discarded in favour of a local situation; they should serve to complement each other.

Spatial Strategic Guidelines

National Policy Documents

Development Facilitation Act, Chapter 1

The Housing Act

The Housing White Paper

Green paper on Development and Planning

National Environmental Management Act

National Spatial Development Perspective

Localised Guidelines

The following is a set of principles/guidelines that are incorporated within the strategies of the municipality:

Formalize informal areas for urban development.

Rural development should be classified in 2 groups (tribal land users and farm workers) and the active participation by tribal and farm communities should be encouraged.

Discourage illegal occupation of land, without compromising development of new settlements.

Focus should be on implementation of plans (IDP) and not only on planning.

Before building houses or allocating housing subsidies, serviced land should be made available. This will lead to more effective and sustainable housing development.

The estimated population density on erven should be taken into consideration when services are provided.

Protect jobs on farms by providing incentives for rural development to discourage urbanization.

Commonages must be managed well with support and guidance by municipalities. Clear guidelines must be set out for the use of the commonage and the users should receive training before they can make use of the commonage.

Maintenance of the existing road network should be priority.

Maintain and protect the natural environment and develop it effectively and in sustainable manner.

HIV/AIDS impacts on land development in various ways and should be taken into account in all strategies. Cemeteries should be carefully planned. The district municipality can take leading role with regard to burials.

Identify suitable land for waste management on a regional basis.

Strategic Guidelines for Poverty Alleviation and Gender Equity

National and Provincial Policy Documents

Constitution, sections regarding basic needs and gender equity

Reconstruction and Development Programme

White Paper on Local Government

SALGA Handbook on "Gender and Development"

Poverty Eradication Strategy of the Free State

Localized Guidelines

Each municipality experience similar and different local poverty situations and gender related problems. These problems should be targeted with the strategies for the IDP.

Specific Population Groups to be targeted

Historically disadvantaged people

Farm workers

Youth and Women (also boys and men)

Disabled people

Child headed households

Single parent headed households

Strategic Guidelines

Involve disadvantaged groups at the planning stage to ensure full ownership of projects/development/transformation.

Community profile: establish a directory of organizations and vulnerable people at ward level.

When disadvantaged people receive ownership of land a conscious effort must be made to ensure access to sustainable methods of production.

Engage with farmers' unions/merging associates to enable involvement of all role players in agriculture development.

Involve tribal authorities in planning and projects.

Cluster similar organisations/projects to use resources better.

Consciously develop skills (overcome illiteracy by using art form as communication).

Provide support to disadvantaged people with tender applications and simplify the process to promote access to tenders.

Community mobilization e.g. street committee, networking.

Illegal immigrants should be dealt with and planned for together with other areas and SADEC.

Implementation of free basic water.

Focused targeting.

Intervention based on well-researched information.

Allocate funds over longer periods (upfront funding).

Appropriate support and monitoring and capacity programs.

Integrated approach (multi sectoral).

Strengthen local partnerships.

Contextualise intervention (local context).

Strategic Environmental Guidelines

National Policy Documents

National Environmental Management Act, Chapter 1 principles

Local Agenda 21

National and Provincial Environmental Management Plans

Strategic Guidelines

Endangered or Degraded Resources in the District

Air quality are threatened by

- Industries that pollute air
- Wood, coal used as energy source
- Township establishment

Water quality are threatened by

- Strom water pollution
- Grey water
- Solid waste pollution
- Graveyards

Biodiversity are threatened by

- Veld fires
- Housing development
- Unsafe Agricultural practices
- Quarries

Locations That Requires Sensitive Management

Clarence - tourism potential

Golden Gate – national park

Platberg – wetland conservation

Fika Patso, Metsi Matso, Sterkfontein and Saulspoort dams

Cultural heritage sites

Archeological sites

Land for settlement below flood line

Economic Activities Which Need Special Attention with Regard to Environmental Impact

Quarrying (sand stone)

Township development

Agricultural development

Industries (tannery)

Trout dam (front fishing)

Waste Management (illegal dumping)

Unsafe working conditions

Risks of Environmental Disasters

Floods (settlement in flood line)

Veldt fires

Drought

HIV/AIDS

Alien species (e.g. eucalyptus trees)

Additional Principles

Municipalities should control subdivision of farmland so that it will not impact negatively on natural resources.

District Municipality should be environmentally sensitive by helping to raise environmental awareness among communities and guide them in adhering to the National Environmental Management Act Principles.

Strategic Guidelines for Local Economic Development

National Policy Documents

Local Government: LED Policy guidelines

NSDP

Local Economic Development Policy Paper

Strategic Guidelines

Focal Economic Sectors and Geographical Areas for Promotion

Tourism (eco-tourism) – Clarens, Qwa-Qwa, Bethlehem, Ficksburg, Fouriesburg, Harrismith, Kestell, Reitz and Memel

Agriculture (agricultural products and agri-businesses)

Whole area of Thabo Mofutsanyana

Fruit production: Ficksburg

Horticulture: Reitz, Bethlehem, Clarens

Agro-packaging: Reitz

Industries - Qwa-Qwa, Tsiame, Harrismith, Bethlehem

Land reform – major economic sectors to address ownership (land tenure) with focus on poverty alleviation and gender sensitivity

Basic Principles for promotion

Labour intensive techniques

Use of SMME's in projects such as repairing roads

Create a database of SMMEs in each municipality

Create district markets

Promote involvement of women

Good marketing strategies

Improve knowledge: empowerment through training

Maintenance of infrastructure (roads, water, sanitation)

Manage the spread of HIV

Major Promotion Instruments

Funds

Resources (capacity, skills, human resources, facilities) and entrepreneurship

Accessible infrastructure

Institutions and policies (local government and other government departments)

Stability, security and safety

Major Target Groups/Beneficiaries

SMMEs

Women

Farm workers

Emerging Farmers

Commonage users

Established / existing business

Investors locally and from overseas

Additional Principles

Local Municipalities should act as agents for local communities to apply for funds. Funds should only be distributed through local municipalities. A condition for LED projects should be proper after care and monitoring facilitated by the local municipality with assistance from the district municipality.

All development efforts of other organs of state or private organisations should go through municipalities.

Institutional and Performance Management Strategic Guidelines

National Policy Principles

Municipal Finance Management Act

Municipal Structures Act

Municipal Systems Act

Strategic Guidelines

Appointments should be in line with Skills Development and Systems Act

Clear communication and sustainable monetary system.

Co-ordination on all levels with the national and provincial departments and district and local municipalities.

Strategies must make provision for alignment, co-ordination and integration mechanism.

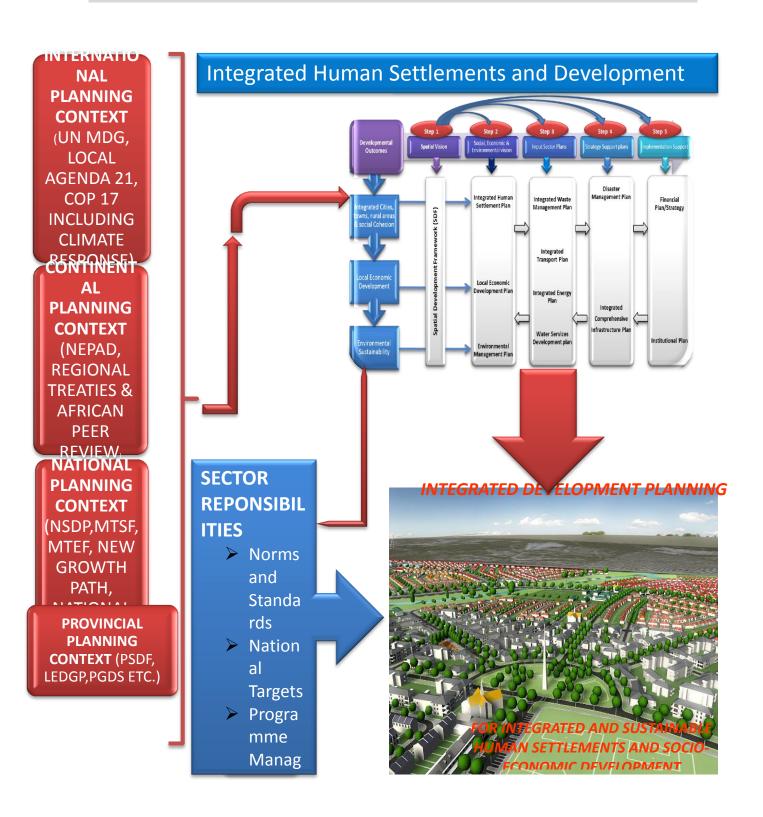
Sustainable and consistent structures at all levels of departments.

All projects and strategies should make provision for adequate participation, advice and decision making at all levels.

Initiating managerial reform

Performance to be in line with the SBDIP

Alignment with National and Provincial Objectives and Programmes



THABO MOFUTSANYANA CAPITAL PROJECTS 2014/2015 Project Description Municipal Name **Budget** Start Date Completion Estimate Date Maluti A R 2 million June 2015 De-built road (July 2014 Phofung Rehabilitation) Lusaka road (Rehabilitation) R 2 million July 2014 June 2015 Rehabilitation of athletic tracks in Charles Mopeli July 2014 June 2015 R 14 million Re-gravelling in QwaQwa rural areas Design and July 2014 June 2015 R 2 million Revamping of Intabazwe Sports facility R 24 million July 2014 June 2015 Nketoana Local Lindley Road R 8 million July 2014 June 2015 paving (2km) Municipality R 1,8 million Reitz Road July 2014 June 2015 Paving Phase 2 (0,34km)Design and Revamping of R 24 million July 2014 June 2015 Petrus Steyn Sports facility Ladybrand Road R 7 million July 2014 Mantsopa Local June 2015 Paving(1,5km fifth Municipal street)

2014/15 IDP PUBLIC PARTICIPATION AND COMMUNITY NEEDS

1. Dihlabeng Local Municipality (Duikfontein Farm)

- Home solar system for 20 houses
- Sports field
- Graceland for cattle(Meyerskop Farm)
- School in the farming areas (Rosendal)
- Roads re-graveling
- Water tanker
- Prepaid electricity
- Portable water
- Scholar transport
- JoJo tanks for water
- Enterprise development for emerging
- Farm evections
- Low cost houses
- Cattle feeds during dry season
- Artisanship for Mr. Sompie

2. Phumelela Local Municipality

- 1,8 km Road Paving(Sarel Cilliers street)
- Assistance with home gardens for ward 5, 7 & 8 which are farming areas.

3. Nketaona Local Municipality

Roads Paving in all towns

4. Maluti A Phofung Local Municipality

- Speed Humps
- Tourism signage
- RDP Houses (Phuthaditjhaba Diapolong)
- Ablution Facilities in Setsing
- Disaster Management
- Project Maintenance
- Pedestrian Bridges (ward 35)
- Roads and low bridge (ward 9)
- Connecter Road between Witsies-Carve and Basotho Cultural Village

5. Setsoto Local Municipality

- District Waste Disposal Site
- School Farms (Hammonia)
- Parks and recreations in all towns
- Scholar transport
- School Hall (Qhowaneng school)
- Access roads in all public facilities eg Graveyards
- Rehabilitation of R26 and R70
- High master light (Ficksburg)
- FET College in Setsoto
- Mobile Clinic
- Pedestrian bridge and connector road (Ward 12 and 14)
- Refurbishment of Meqheleng Holiday Resort
- Development of corporative and NPO's

Projects and Programmes of other Spheres

Projects	Implications to the municipality		
Police, Roads and transport	Improved access road and		
Tonce, Roads and transport	job creation		
Maintenance and repairs	Improved access road and		
manicolatio and repairs	job creation		
S902 Petrus Steyn – Reitz	Improved access road and		
	job creation		
Re- gravelling – Thabo Mofutsanyana	Improved access road and		
	job creation		
P64/2 Reitz -Kestel	Improved access road and		
	job creation		
Qwa-Qwa – Route 4	Improved access road and		
	job creation		
Monontsha Border post road	Improved access road and		
	job creation		
	Improved access road and		
P16/2 Vrede – Memel P16/2	job creation		
New and replacement assets	Improved access road and		
	job creation		
Harrismith logistic hub	Improved access road and		
	job creation		
Projects Specific for job creation	Improved access road and		
	job creation		
Route 4 in Qwa-Qwa	Improved access road and		
Monontsha access route	job creation		
Warden Public Transport Route	Improved access road and		
	job creation		
CDP contractor programme (all district)	Improved access road and		
	job creation		
Hlasela roads (maintenance of local	Improved access road and		
municipality roads in all districts)	job creation		
Grass Cutting (Districts)	Improved access road and		
Doods moultime at interesting (all districts)	job creation		
Roads marking at intersections (all districts)	Improved access road and		
	job creation		

		number for job 3178 in Thabo		
	Mofutsanya municipality			
Rural developn	Rural development and Land reform			
Nketoana LM SDF				
Setsoto LUS				
Humai	n Settlement			
1.Rectified RDP Stock				
Project name				
Phuthaditjaba 500	MALUTI-A-			
PHOFUNG				
Phuthaditjaba 500				
2. Social & Economic facilities				
a)Warden/ Ezenzeleni Multi-Purpos	se PHUMELELA			
b) Schoonplaatz/road & bridge(Wil	· ,			
	PHOFUNG			
Blocked Projects				
a)Paul Roux 52	DIHLABENG			
b)Rosendal 15(Tshwara thebe)	DIHLABENG			
Senekal 150 (Tokollo)	SETSOTO			
IRDP. Phase 4 (Informal Settlement	ts)			
Lindley 100 (Abuja)	NKETOANA			
Petrussteyn 350 (Raloto)				
Reitz 150 (Ntoloana)				
Rosendal 50 (Retlaphela)	DIHLABENG			
Ficksburg 100	SETSOTO			
Marquard 200 (S FANS)	SETSOTO			
Senekal 100 (SXB Civil)	SETSOTO			
Harrismith 200 (Molefe)	MALAUTI-A-PHOFUNG			
Qwa Qwa 400 (Molefe)				
Qwa Qwa 400(Harakisha)				
Qwa Qwa 300 (Robs)				
Kestel 100 (Robs)				
Qwa Qwa 400(Group 2)				
Harrismith 100 (Group 2)				
Paul Roux 50 (Itumeleng)	DIHLABENG			
Clocolan100 (Tshenolo)	SETSOTO			
Ficksburg 100(Sabele)				

Ficksburg 300 (Kambila)		
5.Emergency Housing Assistance		
Project name		
a)Qwa Qwa 100(Mamosa)	MALUTI-A-	
PHOFUNG		
b) Qwa Qwa 100 (Subcobiz)		
c) Qwa Qwa 50 (Cedo)		
d) Memel 200 (Safika)	PHUMELELA	
e) Marquard 50 (Tshwara)	SETSOTO	
f) Marquard 300 (Tshwara) SETSOTO		
3E13O1O		
Provincial Specific Programme		
Project name		
a)Ladybrand/Hobhouse (Makana)		
SETSOTO		
b)Ladybrand200 (Makana)(2010/11)		
SETSOTO		
c) Ladybrand 100		
SETSOTO		
d)Indumo	MALUTI-A-PHOFUNG	
dilidanio	WALOTI-A-ITIOFONG	
e)Bethelhem 271 (Buhle bethu)	MALUTI-A-PHOFUNG	
f) Warden 94 (Koena)		
NKETOANA		
g)Lindley9 (C Max)		
NKETOANA		
h) Warden 336 (Allitori)	NKETOANA	
ii, warden 550 (Allitori)	INKETOANA	
Ficksburg 70 (Big T)	SETSOTO	
3 (3 ,	-	
j) Qwa Qwa 750 (Group Pro)	MALUTI-A-PHOFUNG	
·		
k)Clarence 2 (Tshwara)	DIHLABENG	

Energy 2014/15 Electrification Projects			
Mantsopa Phumelela Nketoana and Maluti A Phofung			
Education			
Memel: Umcebo P/S	DBE	Thabo Mofutsanyana	
Bethlehem: Rehopotswe: Mofutsanyana	(Bohlokor	ng P/S) DBE Thabo	
Warden: Silindokuhle Vrede: Thembalihle	DBE DBE	Thabo Mofutsanyana Thabo Mofutsanyana	
	Social	Development	
Halala Basadi Primary Co-operative Limited			Manufacturing
Mamello Support Group			(Shoe Making)
Eyethu Farming Primary			Mixed Farming
Co-operative Limited			Poultry
Zamani Brick Making			Brick Making
Dibonangwe Multipurpose Primary Co-operative Limited.			Sewing
MCDA Sewing Project (Women)			Sewing
Let us Shine Co-operative Primary Co-operative			Poultry
Maluti Catering Project			Catering
Woodwork and Steel Mak	ing		Woodwork and Steel making